

FOR LEASE | RETAIL SPACE 1037-A Nostrand Ave | 750 SF Retail Space

1037-A Nostrand Ave, Brooklyn, NY 11225


Sam Hartstein 718.437.6100 x155 Sam.H@TriStateCR.com



1037-A Nostrand Ave, Brooklyn, NY 11225



Executive Summary



OFFERING SUMMARY

Available SF: 900 SF

Lot Size: 10.000 SF

Building Size: 46,310 SF

Zoning:

PROPERTY OVERVIEW

Can be combined

LOCATION OVERVIEW

Located in the Prospect Lefferts Gardens neighborhood between Sterling St & Lefferts Ave near the Sterling St train station.

Nearest transit: 2 & 5 trains at Sterling St and the B44 bus line.

Nearby tenants include Chase Bank, Domino's Pizza, BP, TD Bank, Rite Aid, Dunkin', Burger King, Subway, Mobil, Live Good Pharmacy, Tony's Meat Market, Kansas Chicken and Burger, Carver Federal Savings Bank, and more!

Broker is relying on Landlord or other Landlord-supplied sources for the accuracy of said information and has no knowledge of the accuracy of it. Broker makes no representation and/or warranty, expressed or implied, as to the accuracy of such information.




R7-1

1037-A Nostrand Ave, Brooklyn, NY 11225



Additional Photos



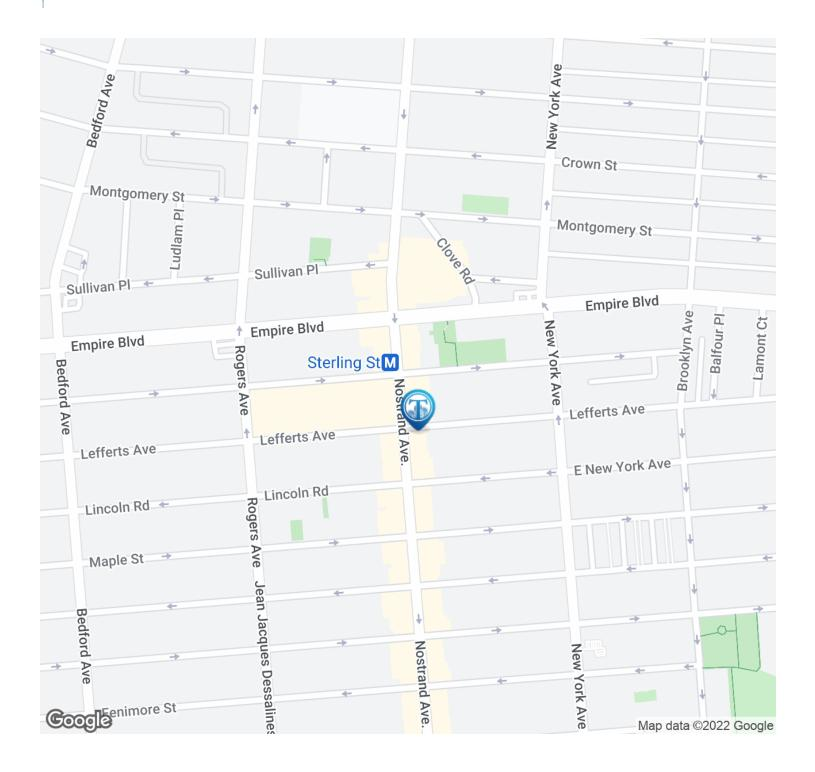




1037-A Nostrand Ave, Brooklyn, NY 11225



Location Map





1037-A Nostrand Ave, Brooklyn, NY 11225



Demographics Map & Report



POPULATION	0.25 MILES	0.5 MILES	1 MILE
Total Population	12,987	46,961	189,606
Average Age	35.3	34.4	34.4
Average Age (Male)	29.8	30.5	31.4
Average Age (Female)	39.2	37.8	37.1
HOUSEHOLDS & INCOME	0.25 MILES	0.5 MILES	1 MILE
Total Households	5,013	18,006	73,497
# of Persons per HH	2.6	2.6	2.6
Average HH Income	\$52,550	\$52,792	\$51,776
, werage i'm meeme	ψ32,330	¥=,,,=	+,

^{*} Demographic data derived from 2010 US Census



1037-A Nostrand Ave, Brooklyn, NY 11225



Retailer Map



