

FOR LEASE | RETAIL SPACE 2,948- 10,889 SF Retail space for lease in Ridgewood!

1519 Decatur street, Ridgewood, NY 11385

Shlomi Bagdadi 718.437.6100 sb@tristatecr.com

2,948- 10,889 SF Retail space for lease in Ridgewood!

1519 Decatur street, Ridgewood, NY 11385



Executive Summary



OFFERING SUMMARY

PROPERTY OVERVIEW

Available SF: 2,948 - 10,889 SF 2,948 - 10,889 SF Retail space for lease in Ridgewood!

-Full window

-Can be combined

-Tons of natural sunlight

Lease Rate: Negotiable LOCATION OVERVIEW

Located in Ridgewood near the Hasley Street and Wilson Avenue subway station

Public Transits: L train at Hasley Street or Wilson Ave 30,350 SF

Nearby local tenants include:

-Bridge and Tunnel Brewery, Queens Brewery

-Houdini Kitchen Laboratory

Building Size: 57,750 SF -Nowadays

-Bushwick Coffee House & Juice Bar

-Bombay Kitchen, Jimmy's Pizza, A Win Xin Kitchen

-Angela's Bakery

-Nat's Hardware

Zoning: M1-4 -CrossFit Bridge & Tunnel



2,948-10,889 SF Retail space for lease in Ridgewood!

1519 Decatur street, Ridgewood, NY 11385




Additional Photos





















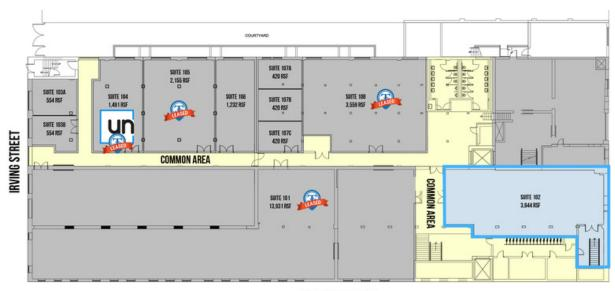


2,948-10,889 SF Retail space for lease in Ridgewood!

1519 Decatur street, Ridgewood, NY 11385



Additional Photos



DECATUR STREET



1519 DECATUR STREET

TOTAL AVILABLE SPACE 2,948 - 10,889 RSF

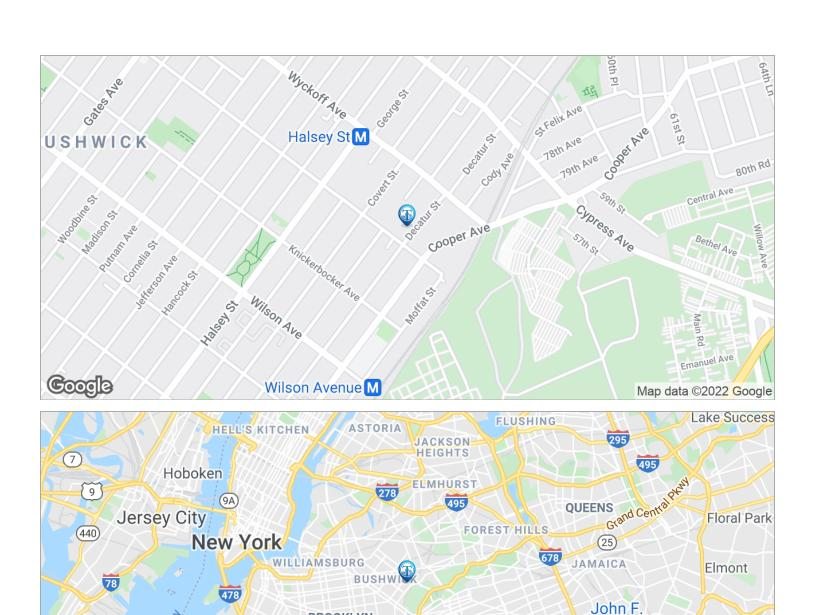


2,948- 10,889 SF Retail space for lease in Ridgewood!

1519 Decatur street, Ridgewood, NY 11385



Location Maps



Broker is relying on Landlord or other Landlord-supplied sources for the accuracy of said information and has no knowledge of the accuracy of it. Broker makes no representation and/or warranty, expressed or implied, as to the accuracy of such information.

(27)

EAST NEW YORK

BROOKLYN

(27)

PARK SLOPE



Valley Stream

Woodmere

Map data ©2022 Google

Kennedy

International

Airport

Bayonne

NEW JERSEY

NEW YORK

SUNSET PARK

BAY RIDGE

2,948-10,889 SF Retail space for lease in Ridgewood!

1519 Decatur street, Ridgewood, NY 11385



Demographics Map & Report



| POPULATION | 0.5 MILES | 1 MILE | 1.5 MILES |
|----------------------|-----------|-----------|-----------|
| Total Population | 26,907 | 131,527 | 276,993 |
| Average age | 30.2 | 30.9 | 31.5 |
| Average age (Male) | 29.5 | 29.2 | 29.9 |
| Average age (Female) | 31.4 | 33.0 | 33.1 |
| | | | |
| HOUSEHOLDS & INCOME | 0.5 MILES | 1 MILE | 1.5 MILES |
| Total households | 8,758 | 42,973 | 94,060 |
| # of persons per HH | 3.1 | 3.1 | 2.9 |
| Average HH income | \$45,485 | \$48,743 | \$49,850 |
| Average house value | \$558,736 | \$539,996 | \$540,341 |

^{*} Demographic data derived from 2010 US Census



2,948- 10,889 SF Retail space for lease in Ridgewood!

1519 Decatur street, Ridgewood, NY 11385



Retailer Map

