Hickory Flat Hw GA, Woodstock, GA 30188





OFFERING SUMMARY

SALE PRICE:	\$660,000
LOT SIZE:	3.21 Acres
ZONING:	Commercial
SUBMARKET:	Cherokee County
PRICE / SF:	\$4.72

PROPERTY OVERVIEW

Amazing Investment Opportunity! This lot is 3.21 acres of raw land zoned commercial with excellent visibility. The property is located at the intersection of GA Highway 140/ Hickory Flat Highway and Sugar Pike Road. The frontage for this lot is off of GA Highway 140/ Hickory Flat Highway. It can be purchased separately or in addition to the adjoining lot of 12.83 acres, creating a total of 16.04 acres of prime real estate! As an assemblage, this intersection would have major frontage on Sugar Pike Road and GA Highway 140/ Hickory Flat Highway.

GDOT and Cherokee County are planning to place a traffic red light and at the intersection of Highway 140 and Sugar Pike Road.

This stoplight is a major improvement and will greatly enhance the appeal of this intersection, drawing the public's attention to a prime, undeveloped lot.

This property is located in South Cherokee County near the Fulton County line.

PROPERTY HIGHLIGHTS

- Excellent Visibility
- Zoned Commercial
- Gas, Electricity, and Water
- · Sloping lot, gradually elevated from road
- Surrounded by continued growth of new subdivisions
- Located in South Cherokee County near Fulton County line

KW COMMERCIAL 695 Mansell Road.

Ste. 120 Roswell, GA 30076 BEN CAVALIER Associate Broker 0: 678.287.4800 C: 404.281.6127 ben@bencavalier.com GA #12225

Each Office Independently Owned and Operated kwcommercial.com

LAND FOR SALE

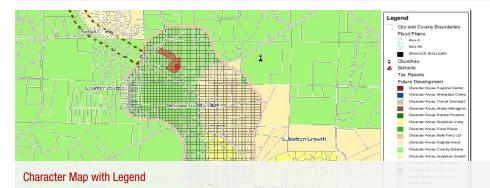
HIGHWAY 140 AND SUGAR PIKE ROAD

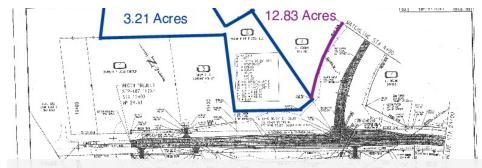


Hickory Flat Hw GA, Woodstock, GA 30188



Corner View of Highway 140 & Sugar Pike





GDOT Construction Plan

KW COMMERCIAL 695 Mansell Road, Ste. 120 Roswell, GA 30076

BEN CAVALIER Associate Broker 0: 678.287.4800 C: 404.281.6127 ben@bencavalier.com GA #12225



Sugar Pike Road View





Cherokee County Tax Parcel Map - Possible Assemblage w/ frontage on Sugar Pike Road

Each Office Independently Owned and Operated kwcommercial.com

Hickory Flat Hw GA, Woodstock, GA 30188



nion Hill Rd ZAXBY'S 2 New Light Ro Simingham Rd Sugar Hickory Rd ATM (Wells Fargo Bank) Hickory Flat Bales , Pike y Flat Rd Rd mingham Rd C CHASE **SUNTRUST** Family Tradition Hickory Flat Ra nRd Dr E Cherokee ATM (BP) Yen Ching Chinese Restaurant Kipp Rd Earney Rd The Union lesvill, Arnold Mill Rd (140) N Arnold Mill Rd Southern Oaks New Providence Rd Providence Rd Tomahawk 1 Google Map data ©2021 Old N. **KW COMMERCIAL BEN CAVALIER** 695 Mansell Road, Associate Broker Ste. 120

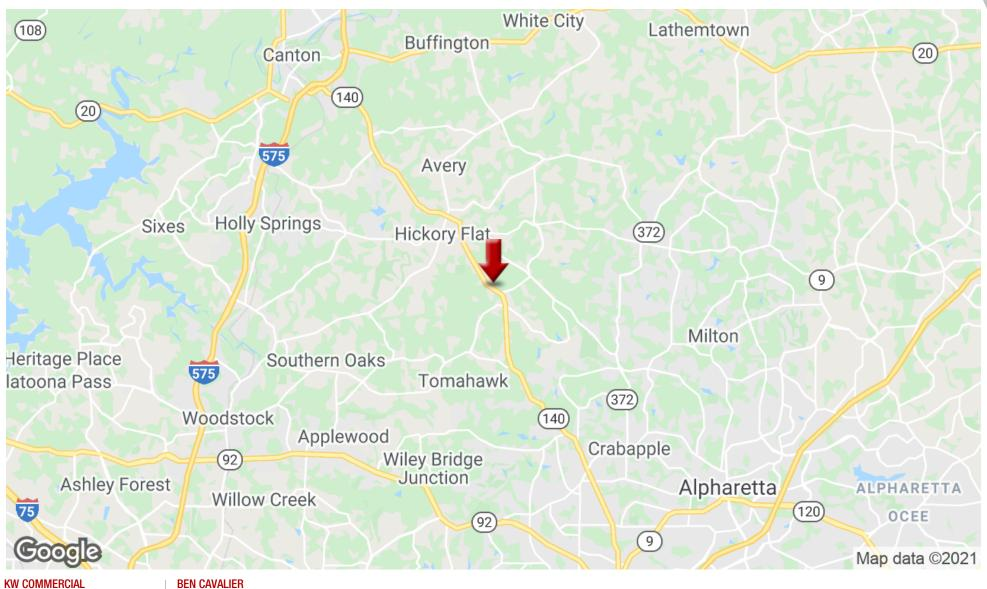
Roswell, GA 30076

0: 678.287.4800 C: 404.281.6127 ben@bencavalier.com GA #12225

Each Office Independently Owned and Operated kwcommercial.com

Hickory Flat Hw GA, Woodstock, GA 30188

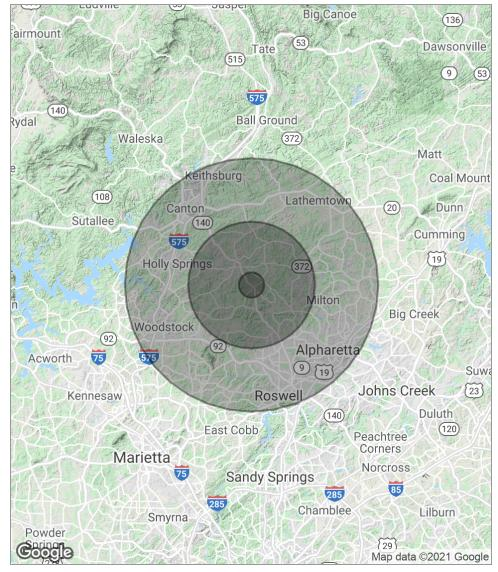




KW COMMERCIAL 695 Mansell Road, Ste. 120 Roswell, GA 30076 BEN CAVALIER Associate Broker 0: 678.287.4800 C: 404.281.6127 ben@bencavalier.com GA #12225

Each Office Independently Owned and Operated kwcommercial.com

Hickory Flat Hw GA, Woodstock, GA 30188



KW COMMERCIAL
695 Mansell Road,
Ste. 120
Roswell, GA 30076

BEN CAVALIER Associate Broker 0: 678.287.4800 C: 404.281.6127 ben@bencavalier.com GA #12225



POPULATION	1 MILE	5 MILES	10 MILES
Total Population	1,930	56,640	323,532
Median Age	35.8	37.8	37.3
Median Age (Male)	36.6	38.0	36.6
Median Age (Female)	35.1	37.7	37.7
HOUSEHOLDS & INCOME	1 MILE	5 MILES	10 MILES
Total Households	1 MILE 640	5 MILES 19,086	10 MILES 116,709
Total Households	640	19,086	116,709

* Demographic data derived from 2010 US Census

Each Office Independently Owned and Operated kwcommercial.com