

Property Description

10,695 SF fully conditioned office warehouse on 3.08 acres. Asking \$1,349,000.

Property is being listed below March 2021 appraisal price. Building consists of 2,413 SF office and 8,282 SF warehouse

Property Highlights

- High Visibility Site
- 200' Frontage
- 30,054 average daily traffic count.
- M1 Zoning
- Easy access to I-10 via Siegen or Industriplex or I-12 via Airline Hwy.

Offering Summary

Sale Price:	\$1,349,000
Lot Size:	3.08 Acres
Building Size:	10,695 SF

Demographics	1 Mile	3 Miles	5 Miles
Total Households	2,348	24,945	60,952
Total Population	5,805	59,465	147,328
Average HH Income	\$84,083	\$81,025	\$83,091

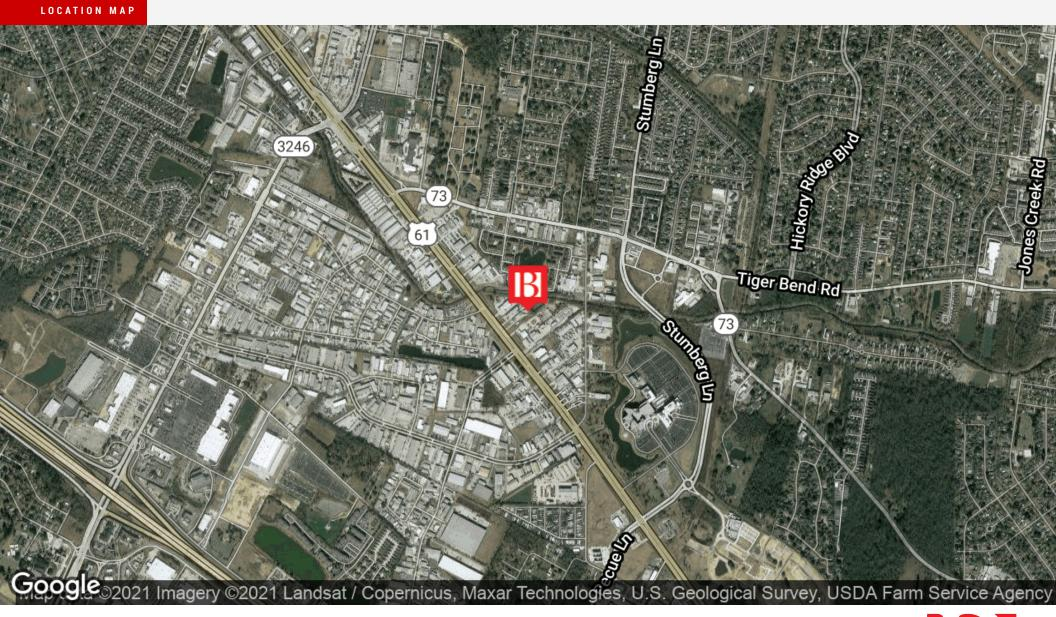
Burden Edmonds

225.931.9222



12139 Airline Hwy

12139 Airline Hwy Baton Rouge, LA 70817



Burden Edmonds

225.931.9222

bedmonds@beaubox.com



Broker of Record, Beau J. Box; Licensed by the Louisiana Real Estate Commission, Mississippi Real Estate Commission, Alabama Real Estate Commission and Florida Real Estate Commission, USA. This information has been secured from sources we believe to be reliable, but we make no representations or warranties, expressed or implied, as to the accuracy of the information. References to square footage or age are approximate. Buyer must verify the information and bears all risk for any inaccuracies. © Beau Box Commercial Real Estate. | April 20, 2021

12139 Airline Hwy

12139 Airline Hwy Baton Rouge, LA 70817

ADDITIONAL PHOTOS





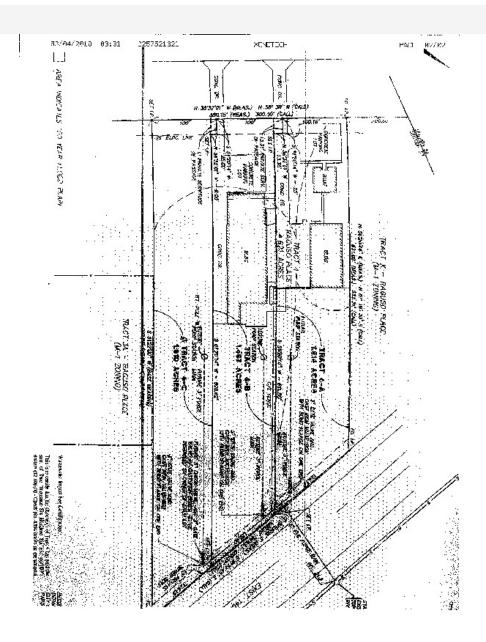


Burden Edmonds

225.931.9222 bedmonds@beaubox.com



Broker of Record, Beau J. Box; Licensed by the Louisiana Real Estate Commission, Mississippi Real Estate Commission, Alabama Real Estate Commission and Florida Real Estate Commission, USA. This information has been secured from sources we believe to be reliable, but we make no representations or warranties, expressed or implied, as to the accuracy of the information. References to square footage or age are approximate. Buyer must verify the information and bears all risk for any inaccuracies. © Beau Box Commercial Real Estate. | April 20, 2021

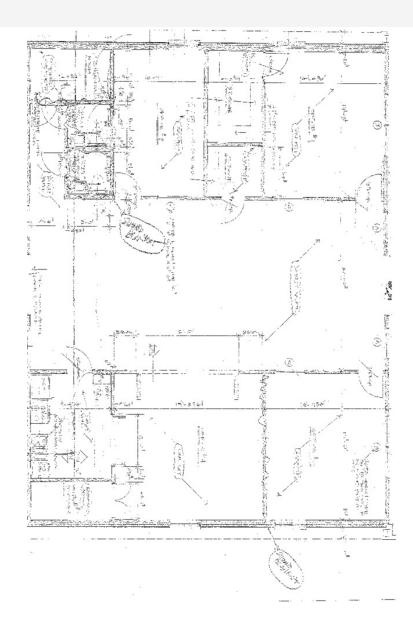


Burden Edmonds

225.931.9222



FLOOR PLANS



Burden Edmonds

225.931.9222

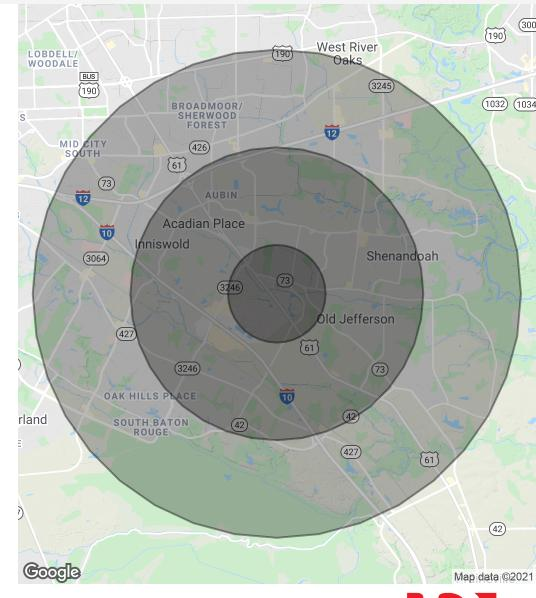


12139 Airline Hwy Baton Rouge, LA 70817

DEMOGRAPHICS MAP & REPORT

Population	1 Mile	3 Miles	5 Miles
Total Population	5,805	59,465	147,328
Average Age	37.9	36.7	37.0
Average Age (Male)	36.8	35.5	34.8
Average Age (Female)	38.6	37.8	39.0
Households & Income	1 Mile	3 Miles	5 Miles
Total Households	2,348	24,945	60,952
# Of Persons Per HH	2.5	2.4	2.4
Average HH Income	\$84,083	\$81,025	\$83,091
Average House Value	\$258,176	\$244,089	\$254,745

^{*} Demographic data derived from 2010 US Census



Burden Edmonds

225.931.9222

