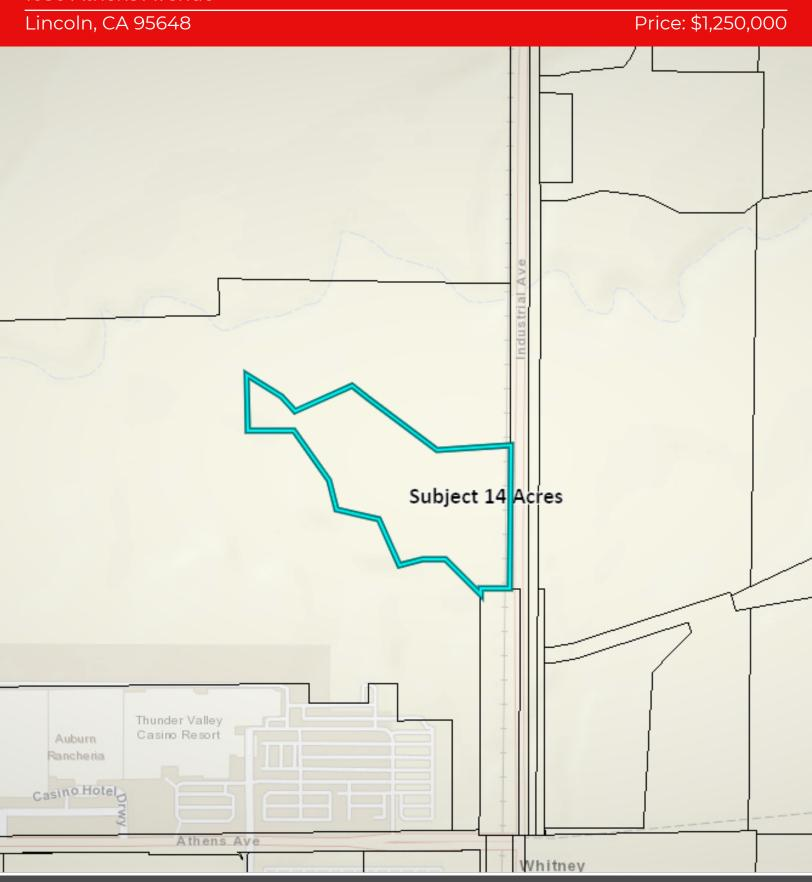
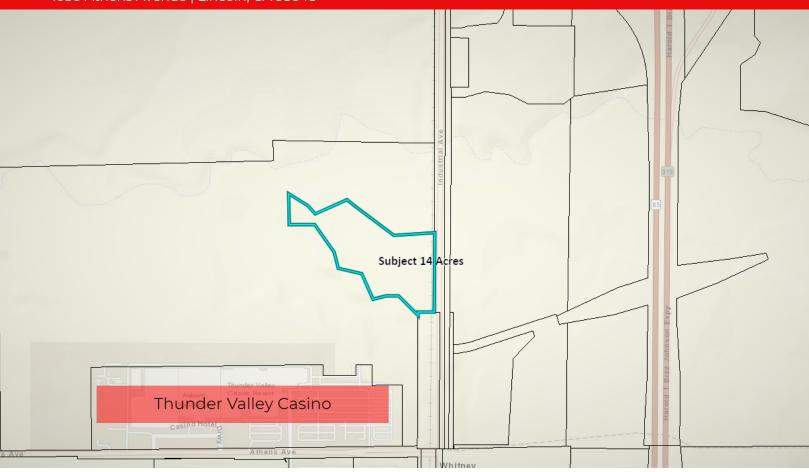
Lincoln Development Land

1030 Athens Avenue



PROPERTY SUMMARY

Lincoln Development Land 1030 Athens Avenue | Lincoln, CA 95648



Property Summary

Lot Size: 14.40 Acres
Price: \$1,250,000
Type: Industrial Land
Zoning: Vacant Industrial
APN: 021-283-024

Property Overview

Irregular shaped parcel fronting Industrial Avenue with Hwy 65 access nearby at Twelve Bridges Road. Mostly level, ungraded and elevated above surrounding parcels. Access believed to be via easement on Athens near Industrial Ave. Property is NOT served by Lincoln or County Sewer. Could be a good location for mini-storage, RV storage, or other low water use until on sewer service. Placer County will likely require Wetlands, Hazardous conditions, and Placer County Conservation Plan (PCCP) studies for development which Seller does not have. Cost estimate for the studies is \$25k+

Location Overview

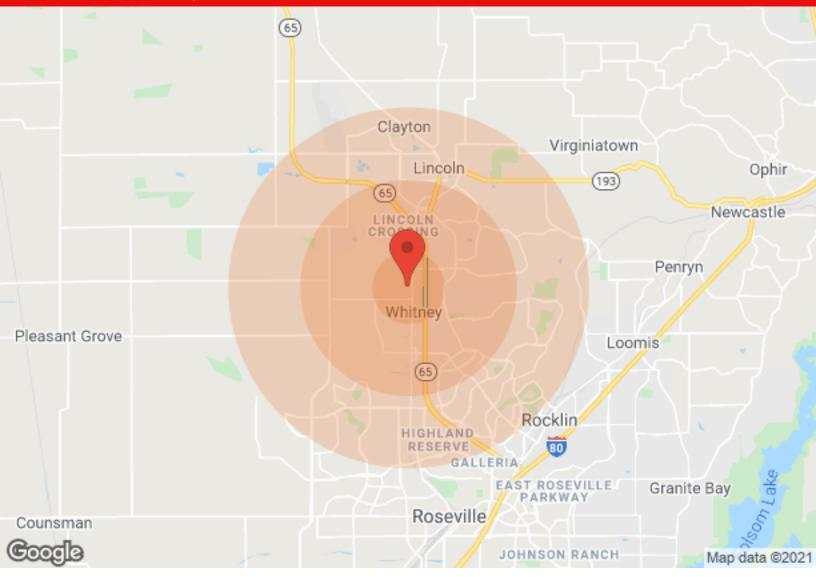
Just north of Thunder Valley Casino fronting Industrial Ave, just south of the Twelve Bridges/Hwy 65 interchange.



REGIONAL MAP Lincoln Development Land 1030 Athens Avenue | Lincoln, CA 95648 Lincoln 193 LINCOLN CROSSING Coyote Pond Park Whitney Sierra Colle Rocklin Granite Sevent HIGHLAND 65 QUAIL GLEN Mahany Park GALLERIA Roseville Golfland Sunsplash PARKWAY Roseville LEAD HILL SIERRA GARDENS JOHNSON RANCH MAIDU son Ranch gional Park Antelope Citrus Heights Google Map data @2021 Imagery @2021 TerraMetrics

DEMOGRAPHICS

Lincoln Development Land 1030 Athens Avenue | Lincoln, CA 95648



Population	1 Mile	3 Miles	5 Miles
Male	N/A	20,585	60,978
Female	N/A	22,171	65,116
Total Population	N/A	42,756	126,094
Age	1 Mile	3 Miles	5 Miles
Ages 0-14	N/A	9,171	26,029
Ages 15-24	N/A	5,912	17,711
Ages 55-64	N/A	4,252	13,381
Ages 65+	N/A	10,382	27,411
Income	1 Mile	3 Miles	5 Miles
Income Median	1 Mile N/A	3 Miles \$110,302	5 Miles \$92,459
Median	N/A	\$110,302	\$92,459
Median < \$15,000	N/A N/A	\$110,302 476	\$92,459 2,186
Median < \$15,000 \$15,000-\$24,999	N/A N/A N/A	\$110,302 476 848	\$92,459 2,186 2,582
Median < \$15,000 \$15,000-\$24,999 \$25,000-\$34,999	N/A N/A N/A N/A	\$110,302 476 848 854	\$92,459 2,186 2,582 3,060
Median < \$15,000 \$15,000-\$24,999 \$25,000-\$34,999 \$35,000-\$49,999	N/A N/A N/A N/A	\$110,302 476 848 854 1,299	\$92,459 2,186 2,582 3,060 4,918
Median < \$15,000 \$15,000-\$24,999 \$25,000-\$34,999 \$35,000-\$49,999 \$50,000-\$74,999	N/A N/A N/A N/A N/A	\$110,302 476 848 854 1,299 2,132	\$92,459 2,186 2,582 3,060 4,918 7,588
Median < \$15,000 \$15,000-\$24,999 \$25,000-\$34,999 \$35,000-\$49,999 \$50,000-\$74,999 \$75,000-\$99,999	N/A N/A N/A N/A N/A N/A	\$110,302 476 848 854 1,299 2,132 2,767	\$92,459 2,186 2,582 3,060 4,918 7,588 7,886

Housing	1 Mile	3 Miles	5 Miles
Total Units	N/A	14,958	45,783
Occupied	N/A	13,953	43,243
Owner Occupied	N/A	11,607	32,283
Renter Occupied	N/A	2,346	10,960
Vacant	N/A	1,005	2,540

