

ADDRESS

1260 SE Lambert St (corner of 13th & Lambert) in Portland, OR

AVAILABLE SPACE

710 RSF-1,751 RSF

RENTAL RATE

Please call for details


HIGHLIGHTS

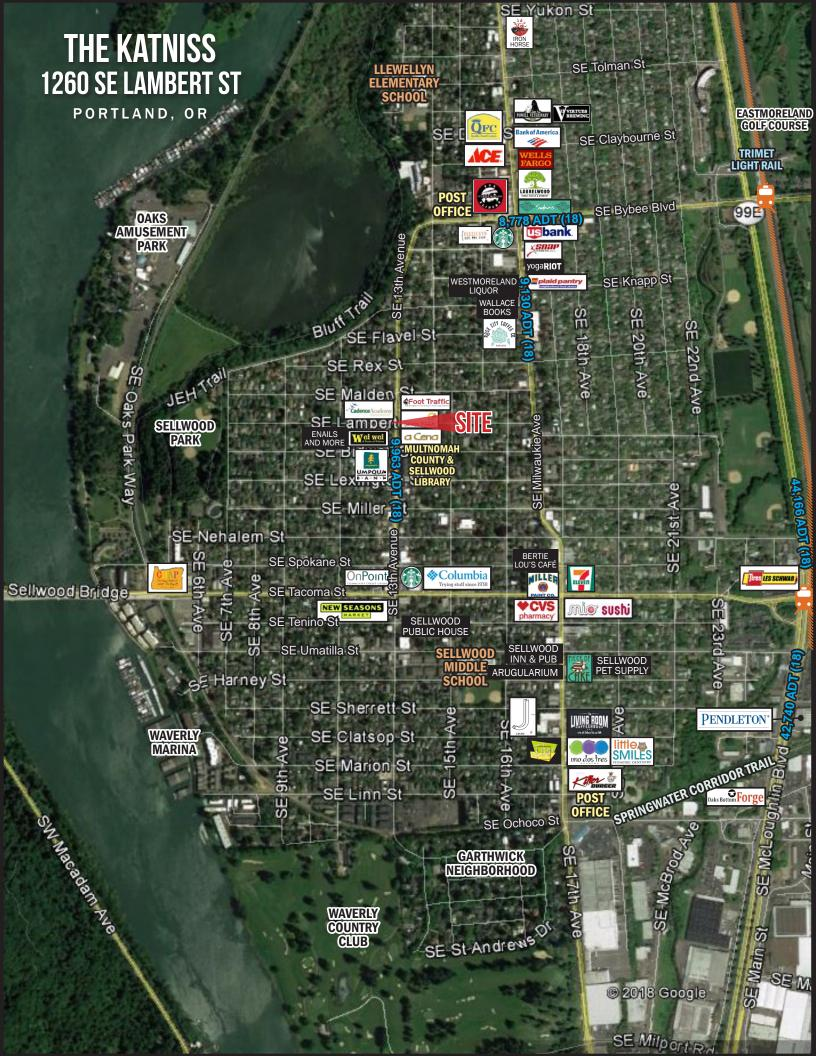
- Prime retail, office and live/work space in the heart of Sellwood!
- Expansive storefronts with full height glass and high ceilings.
- Access to a shared large, outdoor courtyard for seating or amenity space.
- Available now!

TRAFFIC COUNTS

SE 13th Ave > 9,963 ADT ('18)

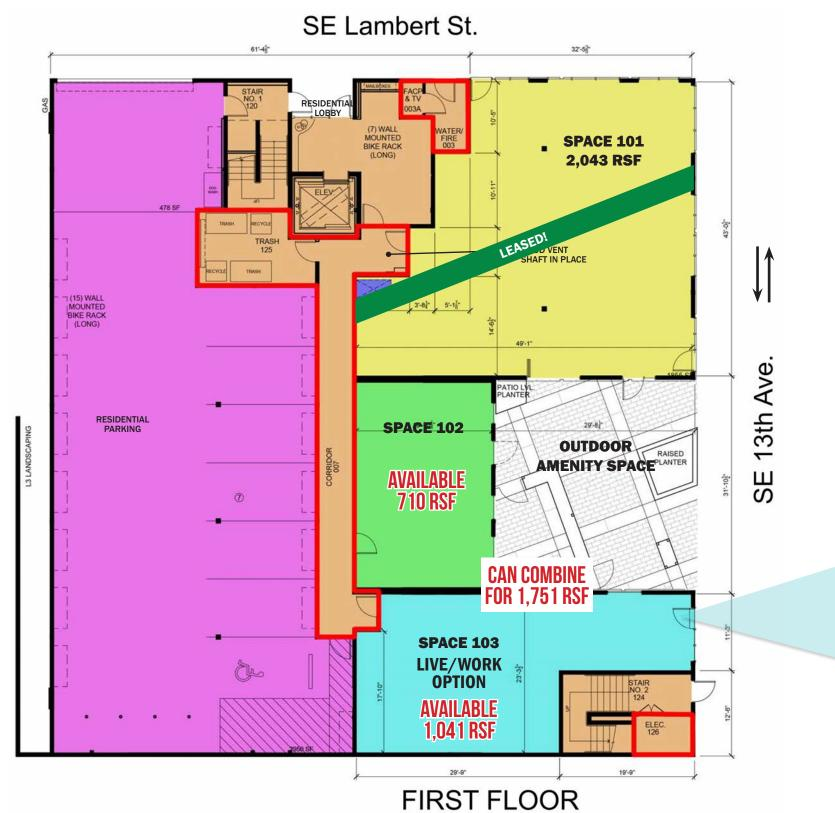






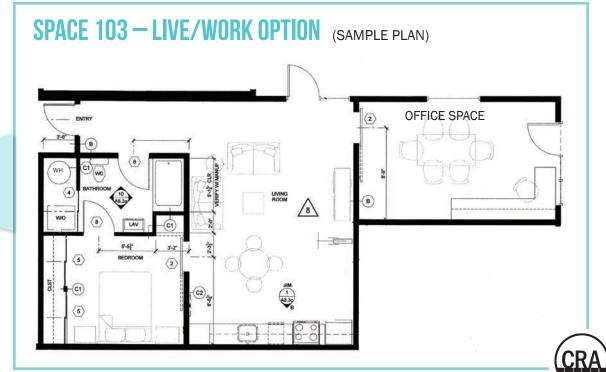
THE KATNISS 1260 SE LAMBERT ST

PORTLAND, OR



THE KATNISS Space 101 - LEASED Common Area





THE KATNISS 1260 SE LAMBERT ST

DEMOGRAPHIC SUMMARY

PORTLAND, OR

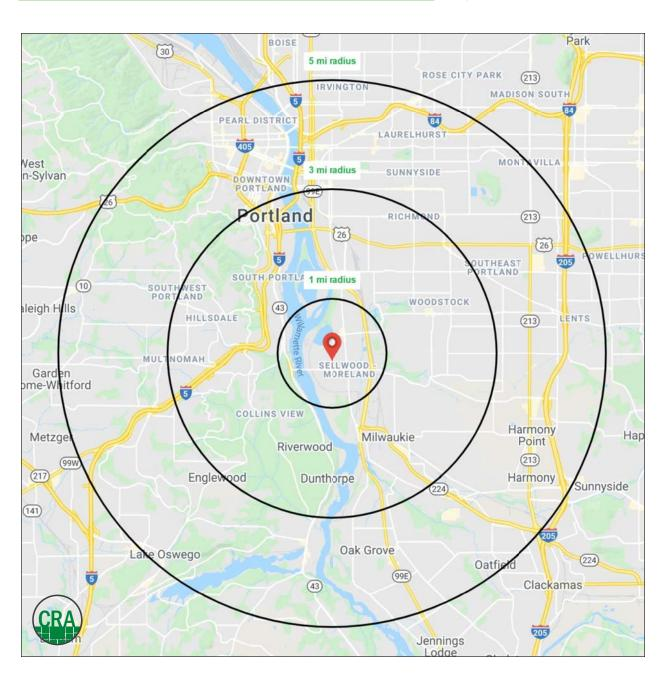
Source: Regis – SitesUSA (2020)	1 MILE	3 MILE	5 MILE
Estimated Population 2020	13,684	136,127	439,507
Projected Population 2025	14,002	138,612	449,115
Average HH Income	\$115,069	\$112,213	\$107,888
Median Home Value	\$533,279	\$488,641	\$497,684
Daytime Demographics 16+	10,481	149,690	468,406
Some College or Higher	89.6%	84.1%	82.1%

\$115,069

Average Household Income 1 MILE RADIUS

38.9

Median Age 1 MILE RADIUS



SUMMARY PROFILE

2000-2010 Census, 2020 Estimates with 2025 Projections

Calculated using Weighted Block Centroid from Block Groups



Lat/Lon: 45.4684/-122.6534

F	เร

This report was produced using data from private and government sources deemed to be reliable. The information herein is provided without representation or warranty.

			_	RS1
	Catniss and, OR 97202	1 mi radius	3 mi radius	5 mi radius
Forti		12 694	126 127	420 507
POPULATION	2020 Estimated Population	13,684 14,002	136,127	439,507
	2025 Projected Population	11,911	138,612	449,115
	2010 Census Population 2000 Census Population	10,928	121,590 115,638	385,320 356,840
š	·	0.5%	0.4%	0.4%
8	Projected Annual Growth 2020 to 2025	1.3%	0.4%	1.2%
	Historical Annual Growth 2000 to 2020			
	2020 Median Age	38.9	38.8	39.2
40	2020 Estimated Households	6,658	62,307	208,325
ноиѕеногрѕ	2025 Projected Households	7,030	65,706	219,514
НО	2010 Census Households	5,680	54,129	175,903
JSE	2000 Census Households	5,319	51,162	160,994
HOL	Projected Annual Growth 2020 to 2025	1.1%	1.1%	1.1%
	Historical Annual Growth 2000 to 2020	1.3%	1.1%	1.5%
	2020 Estimated White	86.7%	83.6%	79.9%
ے ما	2020 Estimated Black or African American	2.1%	2.8%	3.7%
₹E	2020 Estimated Asian or Pacific Islander	4.0%	6.3%	7.8%
RACE AND ETHNICITY	2020 Estimated American Indian or Native Alaskan	0.8%	0.7%	0.8%
\$⊞	2020 Estimated Other Races	6.3%	6.6%	7.8%
	2020 Estimated Hispanic	6.8%	6.9%	8.7%
Щ	2020 Estimated Average Household Income	\$115,069	\$112,213	\$107,888
INCOME	2020 Estimated Median Household Income	\$86,607	\$86,688	\$80,213
N	2020 Estimated Per Capita Income	\$55,998	\$51,566	\$51,431
	2020 Estimated Elementary (Grade Level 0 to 8)	0.8%	1.6%	2.2%
	2020 Estimated Some High School (Grade Level 9 to 11)	1.3%	2.8%	3.1%
EDUCATION (AGE 25+)	2020 Estimated High School Graduate	8.3%	11.6%	12.6%
XT E 24	2020 Estimated Some College	19.5%	19.3%	19.8%
ge	2020 Estimated Associates Degree Only	6.7%	6.7%	6.9%
 	2020 Estimated Bachelors Degree Only	36.3%	32.8%	32.6%
	2020 Estimated Graduate Degree	27.0%	25.2%	22.7%
S	2020 Estimated Total Businesses	867	8,850	32,499
ZES	2020 Estimated Total Employees	6,704	114,103	347,181
BUSINESS	2020 Estimated Employee Population per Business	7.7	12.9	10.7
<u>m</u>	2020 Estimated Residential Population per Business	15.8	15.4	13.5





Licensed brokers in Oregon & Washington

