

# 324 ACRE BULL VALLEY FARM

#### Woodstock IL 60098

#### For more information contact:

Mark Goodwin 1-815-741-2226 mgoodwin@bigfarms.com

Goodwin & Associates Real Estate, LLC is an AGENT of the SELLERS.





County: McHenry
Township: Greenwood
Gross Land Area: 324 Acres

Property Type: Vacant Farm Land
Possible Uses: Agricultural Production

 Total Investment:
 \$2,997,000.00

 Unit Price:
 \$9250.00 per acre

Productivity Index (PI): 118.1

Buildings: No Buildings on this Parcel



This is a beautiful sprawling farm located in Bull Valley, a quaint community, with a population of 1200. Bull Valley is just 5 miles east of Woodstock, IL. Woodstock metra station is only 3.4 miles west. Bull Valley is also 41 miles east of Rockford, Illinois. Combination farm with approximately 100 non-tillable timber acres.



Woodstock IL 60098



#### LISTING DETAILS

**GENERAL INFORMATION** 

**Listing Name:** 324 Acre Bull Valley Farm

Tax ID Number/APN: 08-34-400-016, 08-35-100-004, 08-35-300-001, 08-35-100-005, 08-35-100-006, 08-35-300-002,

08-35-200-012, 08-35-400-001, 08-26-400-013 08-26-300-006

Possible Uses: Agriculture production, recreational or future development.

**Zoning:** Currently zones Agriculture by McHenry County.

**AREA & LOCATION** 

School District: Woodstock Community School District 200

Market Type: Rural Suburban

**Location Description:** This is a beautiful sprawling farm located in Bull Valley, a quaint community, with a population of

1200. Bull Valley is just 5 miles east of Woodstock, IL. Bull Valley is also 41 miles east of Rockford,

Illinois.

Site Description: This 324 acre gently rolling productive Bull Valley Farm is located in Bull Valley, IL, a quaint

community, with a population of 1200. This farm has an average PI of 118.1. Bull Valley is just 5

miles east of Woodstock, and 6.2 miles west of McHenry, IL.

Side of Street: This farm sits south of Thompson Road and east of N. Fleming road.

Highway Access: IL 120 is located .5 miles to the northwest of the property.

**Road Type:** The roads are blacktop asphalt construction.

Property Visibility: This 324 acre farm has 1900 feet of visibility along Thompson road.

Largest Nearby Street: Illinois 120 is less than .5 miles to the northwest.

**Transportation:** The Woodstock Metra station is located 3.5 miles to the east and O'Hare airport is 47 miles to the

east and south and the Chicago/Rockford International airport is 43 miles to the west.

LAND RELATED

Lot Frontage (Feet): This 324 acre farm has 1900 feet of frontage along Thompson Rd and 500 feet along Fleming road.

Tillable Acres: This 324 acre Bull Valley Farm has 230.35 tillable acres.

Lot Depth: This farm varies in depth from 3500 to 5200 feet north to south and 3900 feet east to west.

**Buildings:** There are no buildings on this farm.

Flood Plain or Wetlands: There are no wetlands or flood plains on this property. See the FEMA report and Wetlands map for

further detail.

**Topography:** This property is a gently rolling land with some timber. See the Topography and Contours maps for

further detail.

FSA Data: 325.31 Farmland acres

230.35 Cropland acres

No CRP acres with approximately 103 acres considered HEL.

Corn Base Acres 102.7 with a PLC Yield of 121 Soybean Base Acres 109.9 with a PLC Yield of 36 Wheat base of 13.1 Acres with a PLC Yield of 61

Soil Type: Lena Muck (210A)

Houghton Muck (103A) Fox Silt Loam (327B) Casco Loam (323C2)

Available Utilities: Electric

**FINANCIALS** 

Finance Data Year: Taxes paid in 2018 for 2019

Real Estate Taxes: Acres Tax ID Taxes per parcel

5.77 08-34-400-016 3638.52 26.66 08-35-100-004 753.06 78.84 08-35-300-001 1472.24



39.65 08-35-100-005 1138.66 39.63 08-35-100-006 1010.36 39.65 08-35-300-002 452.48 66.98 08-35-200-012 967.06 22.8 08-35-400-001 40.38 1.67 08-26-400-013 0 1.62 08-26-300-006 23.3 Total Acres Total Taxes Taxes Per Acre

323.27 9496.06 29.38

**Investment Amount:** The total investment for these parcels is \$2,997,000.00 or \$9250.00 per acre

LOCATION

Address: Greenwood Township

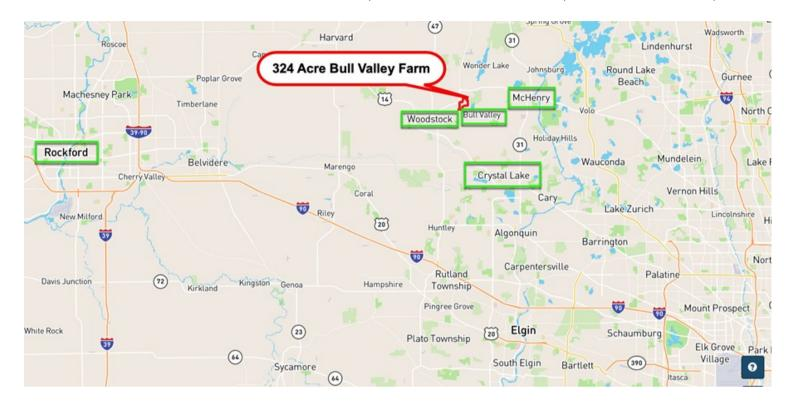
Woodstock, IL 60098

County: McHenry





### ROADWAYS MAP 324 ACRE BULL VALLEY FARM, GREENWOOD TOWNSHIP, MCHENRY COUNTY, IL







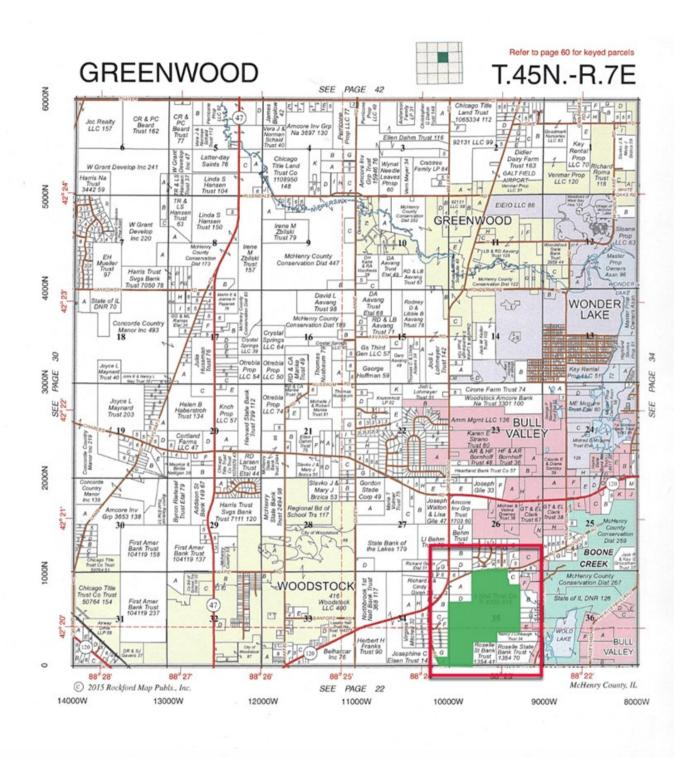
# AERIAL MAP 324 ACRE BULL VALLEY FARM, GREENWOOD TOWNSHIP, MCHENRY COUNTY, IL







### PLAT MAP 324 ACRE BULL VALLEY FARM, GREENWOOD TOWNSHIP, MCHENRY COUNTY, IL



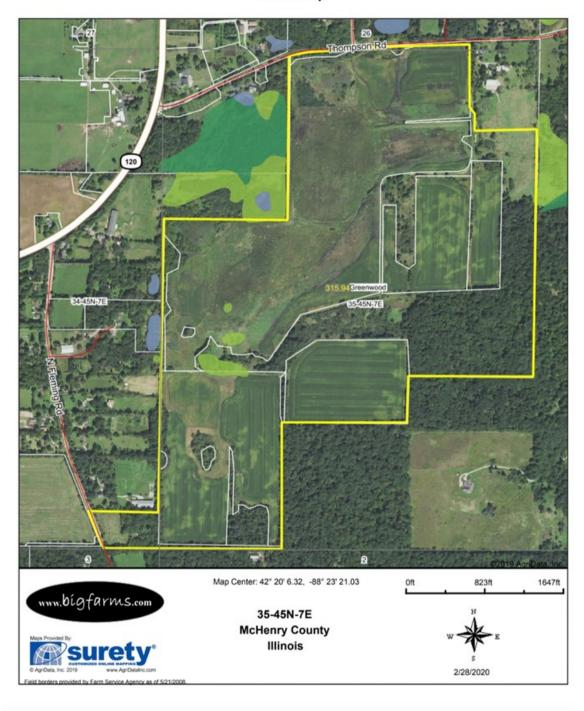
Plat Map reprinted with permission of Rockford Map Publishers, Inc.





### PLAT MAP 324 ACRE BULL VALLEY FARM, GREENWOOD TOWNSHIP, MCHENRY COUNTY, IL

#### **Aerial Map**

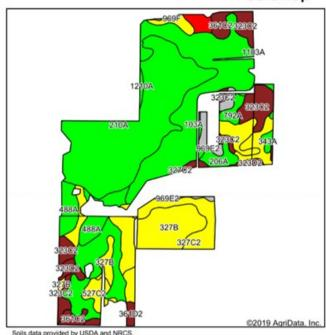


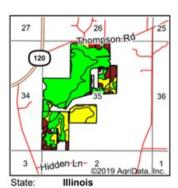




### SOIL MAP 324 ACRE BULL VALLEY FARM, GREENWOOD TOWNSHIP, MCHENRY COUNTY, IL

#### Soils Map





McHenry County: 35-45N-7E Location: Township: Greenwood Acres: 230.35 2/28/2020 Date:







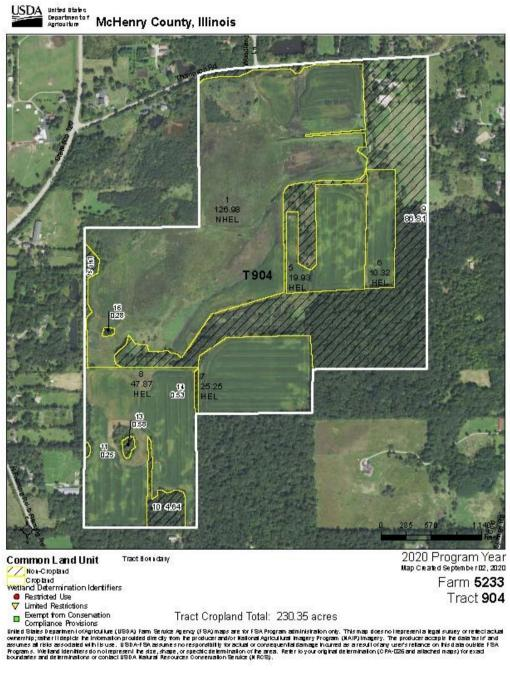
Code	Soil Description	Acres	Percent of field	II. State Productivity Index Legend	Corn Bu/A	Soybeans Bu/A	Crop productivity index for optimum management
210A	Lena muck, 0 to 2 percent slopes	62.58	27.2%		170	55	12
103A	Houghton muck, 0 to 2 percent slopes	46.22	20.1%		175	57	13
**327B	Fox silt loam, 2 to 4 percent slopes	28.07	12.2%		**148	**48	**10
**323C2	Casco loam, 4 to 6 percent slopes, eroded	16.61	7.2%		**130	**43	**9
"327C2	Fox silt loam, 4 to 6 percent slopes, eroded	16.48	7.2%		**142	**46	**10
104A	Virgil silt loam, 0 to 2 percent slopes	11.36	4.9%		182	56	13
488A	Hooppole loam, 0 to 2 percent slopes	10.98	4.8%		163	54	12
329A	Will loam, 0 to 2 percent slopes	5.28	2.3%		174	58	12
**361C2	Kidder loam, 4 to 6 percent slopes, eroded	4.74	2.1%		**130	**44	**9
**969E2	Casco-Rodman complex, 12 to 20 percent slopes, eroded	4.40	1.9%		**95	**32	**7
**527C2	Kidami loam, 4 to 6 percent slopes, eroded	3.42	1.5%		**149	**48	**10
206A	Thorp silt loam, 0 to 2 percent slopes	3.39	1.5%		170	55	12
**323D2	Casco loam, 6 to 12 percent slopes, eroded	3.32	1.4%		**126	**41	**9
**323B	Casco loam, 2 to 4 percent slopes	2.67	1.2%		**139	**46	**10
153A	Pella silty clay loam, cool, 0 to 2 percent slopes	2.48	1.1%		183	60	13
792A	Bowes silt loam, 0 to 2 percent slopes	2.32	1.0%		176	57	13
**290C2	Warsaw loam, 4 to 6 percent slopes, eroded	2.16	0.9%		**153	**49	**11
**361D2	Kidder loam, 6 to 12 percent slopes, eroded	1.85	0.8%		**127	**43	**9
343A	Kane silt loam, 0 to 2 percent slopes	1.08	0.5%		168	55	12
1210A	Lena muck, 0 to 2 percent slopes, undrained	0.69	0.3%		170	55	12
**969F	Casco-Rodman complex, 20 to 30 percent slopes	0.25	0.1%		**94	**32	**7
	Weighted Average					51.9	118.

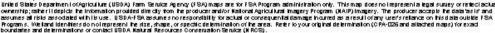
Table: Optimum Crop Productivity Ratings for Illinois Soil by K.R. Olson and J.M. Lang, Office of Research, ACES, University of Illinois at Champaign-Urbana. Version: 1/2/2012 Amended Table S2 B811
Crop yields and productivity indices for optimum management (8811) are maintained at the following NRES web site: <a href="http://soilproductivity.nres.illinois.edu/">http://soilproductivity.nres.illinois.edu/</a>\*\*\*
Indexes adjusted for slope and erosion according to Bulletin 811 Table S3
\*c: Using Capabilities Class Dominant Condition Aggregation Method
Soils data provided by USDA and NRCS. Soils data provided by University of Illinois at Champaign-Urbana.





#### **FSA MAP**

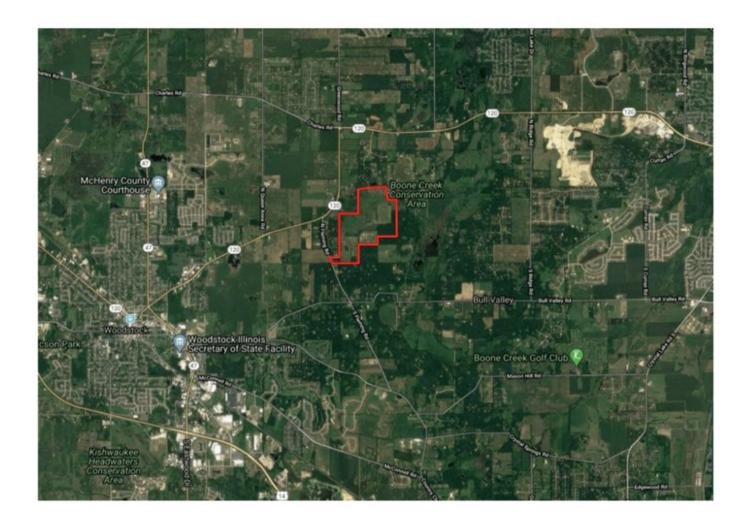








# WIDE AERIAL MAP 324 ACRE BULL VALLEY FARM, GREENWOOD TOWNSHIP, MCHENRY COUNTY, IL

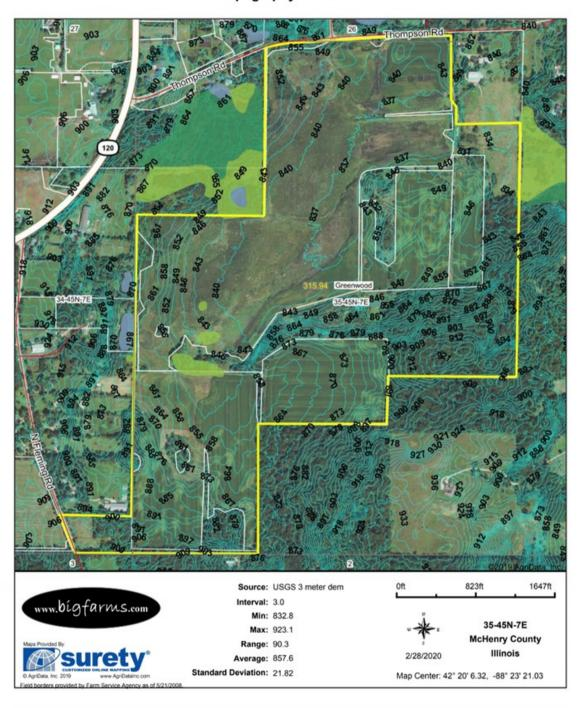






### CONTOURS MAP 324 ACRE BULL VALLEY FARM, GREENWOOD TOWNSHIP, MCHENRY COUNTY, IL

#### **Topography Contours**







# AREA MAP 324 ACRE BULL VALLEY FARM, GREENWOOD TOWNSHIP, MCHENRY COUNTY, IL

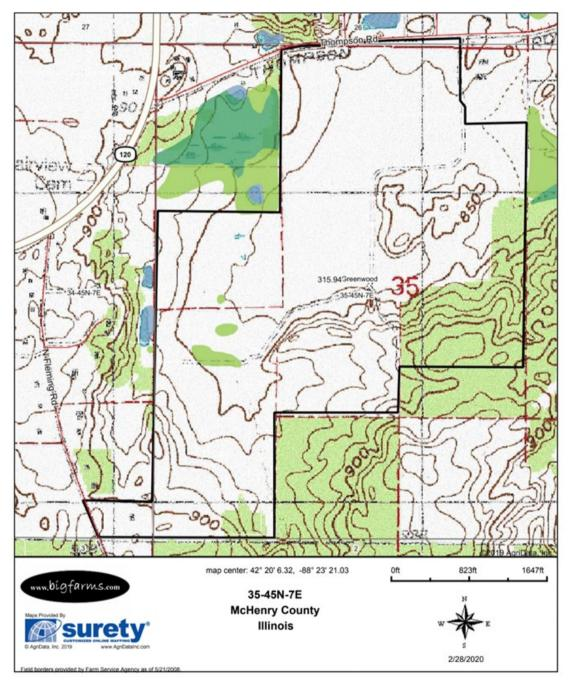






# TOPOGRAPHY MAP 324 ACRE BULL VALLEY FARM, GREENWOOD TOWNSHIP, MCHENRY COUNTY, IL

# **Topography Map**

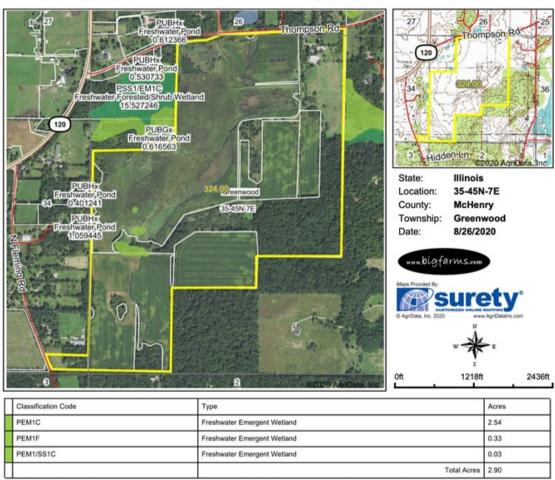






### WETLANDS MAP 324 ACRE BULL VALLEY FARM, GREENWOOD TOWNSHIP, MCHENRY COUNTY, IL

#### Wetlands Map



Data Source: National Wetlands Inventory website. U.S. Dol, Fish and Wildlife Service, Washington, D.C. http://www.fws.gov/wetlands/

Field borders provided by Farm Service Agency as of 5/21/2008.





### FEMA REPORT 324 ACRE BULL VALLEY FARM, GREENWOOD TOWNSHIP, MCHENRY COUNTY, IL

#### **FEMA Report** 26 Thompson Rd 120 120 22400 AREA OF MINIMAL FLOOD HAZARD भारतिका प्र 17111C0200J eff. 2006-11-16 State: McHenry Date: 8/26/2020 35-45N-7E Location: Greenwood ww.bigfarms.o ©2020 AgriData. Inc. NFIP Participation Number Percent Name County McHenry County 170732 McHenry 100% Regular 324.00 324.00 100% Map Change Date Case No. Acres Percent No 0 0% Description Zone SubType Acres Percent AREA OF MINIMAL FLOOD HAZARD Outside 500-year Floodplain 324 100% Total 324 100% Panel Effective Date Acres Percent 17111C0200J 11/16/2006 324 100%

Flood related information provided by FEMA

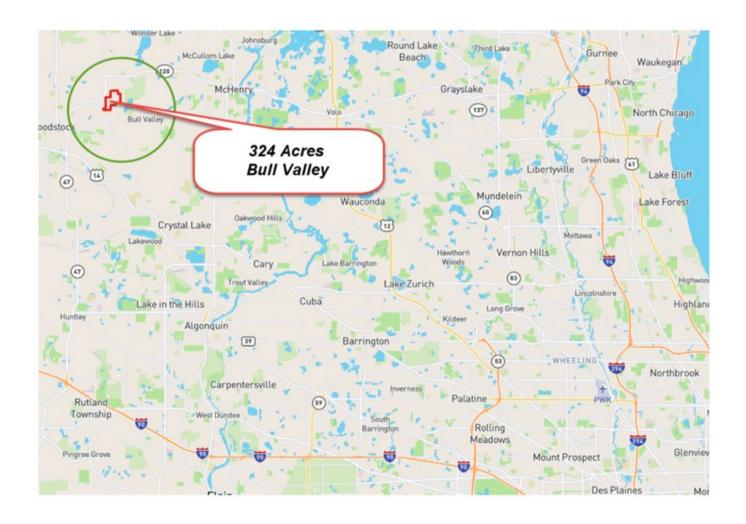


Mark Goodwin Phone: 815-741-2226 mgoodwin@bigfarms.com Total

324 100%



# LOCATION MAP 324 ACRE BULL VALLEY FARM, GREENWOOD TOWNSHIP, MCHENRY COUNTY, IL





Woodstock IL 60098



#### MARK GOODWIN PROFESSIONAL BIOGRAPHY

Goodwin & Associates Real Estate, LLC is an experienced Illinois land brokerage firm located in Shorewood, Illinois. We specialize in vacant land sales including farmland and commercial/residential development land. Managing Illinois Land Broker and owner, Mark Goodwin, has extensive background in both agriculture and Real Estate, which provides him the knowledge to effectively negotiate and close transactions.

Since 1996, Mark Goodwin has successfully provided brokerage services to landowners throughout the Midwest earning him the title of Accredited Land Consultant, (ALC) designated by the Realtors Land Institute. Throughout his life experiences Mark has acquired a unique background of understanding both the agricultural side of land sales as well as the development side and has made numerous valuable contacts with land owners, brokers and developers. Mark was awarded Illinois Land Broker of the Year in 2011 by the Illinois RLI Chapter.



#### AGENCY DISCLOSURE

Goodwin & Associates Real Estate, LLC has previously entered into an agreement with a client to provide certain real estate Illinois brokerage services through a Broker Associate who acts as that client's designated agent. As a result, **Broker Associate will not be acting as your agent but as agent of the seller**.

#### **DISCLAIMER**

These materials were prepared by Goodwin & Associates Real Estate, LLC, and contain selected information pertaining to the Property, and do not purport to be all-inclusive or to contain all of the information which prospective investors or users may desire. Additional information and an opportunity to inspect the Property will be made available upon request. Neither the Owner nor Goodwin & Associates Real Estate, LLC, nor any of their respective directors, officers, employees, shareholders or affiliates have made any representation or warranty, express or implied, as to the accuracy or completeness of this Presentation of any of its contents, and no legal commitment or obligation shall arise by reason of the Presentation or its contents. While we obtained the information above from sources we believe to be reliable, we have not verified the occupancy and make no guaranty, warranty or representation about it. It is submitted subject to the possibility of errors, corrections, change of price, or withdrawal without notice. If we have included projections, opinions, assumptions, or estimates they are for the purpose of example only, and may not represent current or future performance of the property. You, your tax, and legal advisers should conduct your own investigations of the property and the transaction.

