1900 RICHMOND RD., MCHENRY, IL 60050

FOR LEASE

Retail Property



NEIGHBORHOOD CENTER

| UNITS | SIZE | LEASE RATE |
|--------------------|-----------|---------------|
| 1900 Richmond Rd. | 86,109 SF | \$12.00 SF/yr |
| 1906 Richmond Rd. | 4,200 SF | \$12.00 SF/yr |
| 1908 Richmond Rd. | 1,322 SF | \$12.00 SF/yr |
| 19 18 Richmond Rd. | 4.200 SF | \$12.00 SF/vr |





PROPERTY FEATURES

Multiple units available 1,322 sf. - 86,109 sf. Lease Price: \$12/sf, CAM: \$1.90/sf, Tax: \$1.25/sf Great Visibility, Richmond Rd (US Hwy 31) McDonald's, American Mattress, Hobby Lobby, Goodwill & Family Video all part of current Center Mix Call Broker for additional information& Incentives





Wayne Kurchina, CCIM, CIPS

MANAGING BROKER/OWNER 815.344.8900

wayne.kurchina@sperrycga.com IL #471.000538 | WI #56313-090

Each office independently owned and operated.

FOR LEASE

1900 RICHMOND RD., MCHENRY, IL 60050

Retail Property





Wayne Kurchina, CCIM, CIPS

MANAGING BROKER/OWNER 815.344.8900


wayne.kurchina@sperrycga.com IL #471.000538 | WI #56313-090

Each office independently owned and operated.

FOR LEASE

1900 RICHMOND RD., MCHENRY, IL 60050

Retail Property





Wayne Kurchina, CCIM, CIPS

MANAGING BROKER/OWNER

815.344.8900

wayne.kurchina@sperrycga.com IL #471.000538 | WI #56313-090

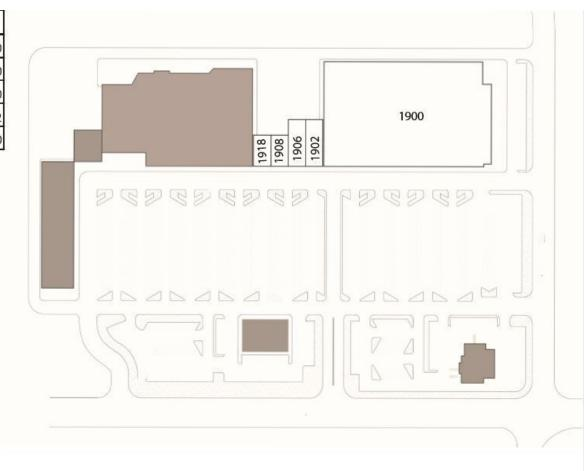
Each office independently owned and operated.

FOR LEASE

Retail Property

| 1900 RICHMO | ND RD | MCHENRY | IL 6 | 0050 |
|--------------------|-----------------|----------------|--|------|
| | ctrusts for the | | CORPORATION OF THE PERSON OF T | |

| Suite | Tenant | SF |
|-------|--------------|--------|
| 1900 | Available | 86,550 |
| 1902 | Available | 4,200 |
| 1906 | Family Video | 4,200 |
| 1908 | Available | 1,322 |
| 1918 | Available | 4,200 |





Wayne Kurchina, CCIM, CIPS

MANAGING BROKER/OWNER 815.344.8900

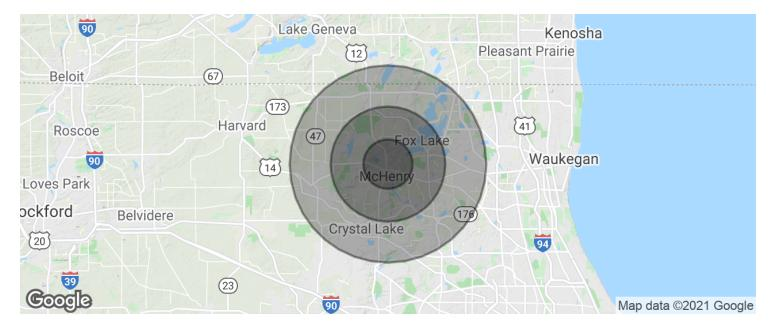
wayne.kurchina@sperrycga.com IL #471.000538 | WI #56313-090

Each office independently owned and operated.

FOR LEASE

Retail Property

1900 RICHMOND RD., MCHENRY, IL 60050



| POPULATION | 3 MILES | 7 MILES | 12 MILES |
|---------------------|-----------|-----------|-----------|
| Total population | 33,680 | 116,747 | 354,368 |
| Median age | 37.4 | 38.2 | 37.3 |
| Median age (Male) | 35.7 | 37.6 | 36.4 |
| Median age (Female) | 38.5 | 38.6 | 37.9 |
| HOUSEHOLDS & INCOME | 3 MILES | 7 MILES | 12 MILES |
| Total households | 12,954 | 43,426 | 128,893 |
| # of persons per HH | 2.6 | 2.7 | 2.7 |
| Average HH income | \$74,919 | \$84,405 | \$86,543 |
| Average house value | \$280,479 | \$295,564 | \$287,526 |

^{*} Demographic data derived from 2010 US Census



Wayne Kurchina, CCIM, CIPS MANAGING BROKER/OWNER

815.344.8900

wayne.kurchina@sperrycga.com IL #471.000538 | WI #56313-090

Each office independently owned and operated.

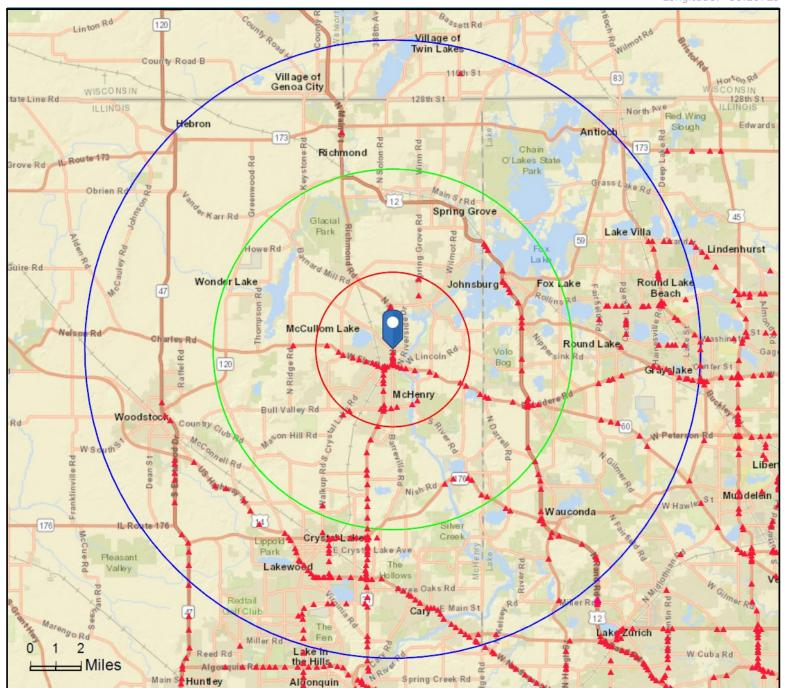


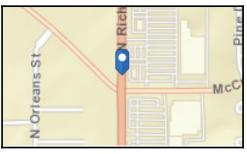
Traffic Count Map

1900 N Richmond Rd, Mchenry, Illinois, 60050 Rings: 3, 7, 12 mile radii

Prepared by Esri Latitude: 42.35446

Longitude: -88.26729





Source: ©2018 Kalibrate Technologies (Q3 2018).

Average Daily Traffic Volume

▲Up to 6,000 vehicles per day

▲6,001 - 15,000

▲ 15,001 - 30,000

▲ 30,001 - 50,000

▲50,001 - 100,000

▲More than 100,000 per day



February 07, 2019

© 2019 Esri Page 1 of 1