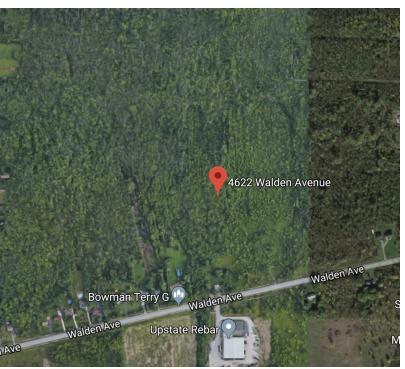
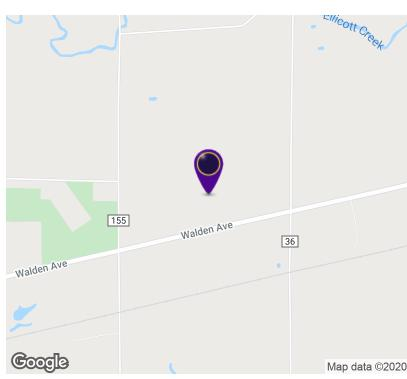
## 4622 Walden Avenue

Lancaster, NY 14086





## **OFFERING SUMMARY**

Sale Price:

\$499,900

Available SF: 16.5 Acres

Lease Rate: Negotiable development or commercial development.

PROPERTY OVERVIEW

LOCATION OVERVIEW

479' Frontage on the highly trafficked Walden Avenue. Located near the corner of Walden Avenue and Ransom Road. 16.5 acres. Close proximity to a plethora of

Single family house completely renovated recently currently rented on a month to

month rental. Clarence school district. 300' of depth. Zoned commercial. Balance zoned agricultural. Residential or commercial redevelopment site available for sale or lease. 16.5 acres. Built-to-suit ready. Located on Walden Avenue between Townline Road and Ransom Road, less than 15 minutes from the Buffalo Niagara International Airport. Situated within the Walden Avenue Industrial Corridor. All

utilities to site. Proximate to retail, restaurants, and services. Ideal for residential

retail, restaurants, and services.

PROPERTY HIGHLIGHTS

Lot Size: 16.5 Acres · Residential Development

· Commercial Development

• Situated within the Walden Avenue Industrial Corridor

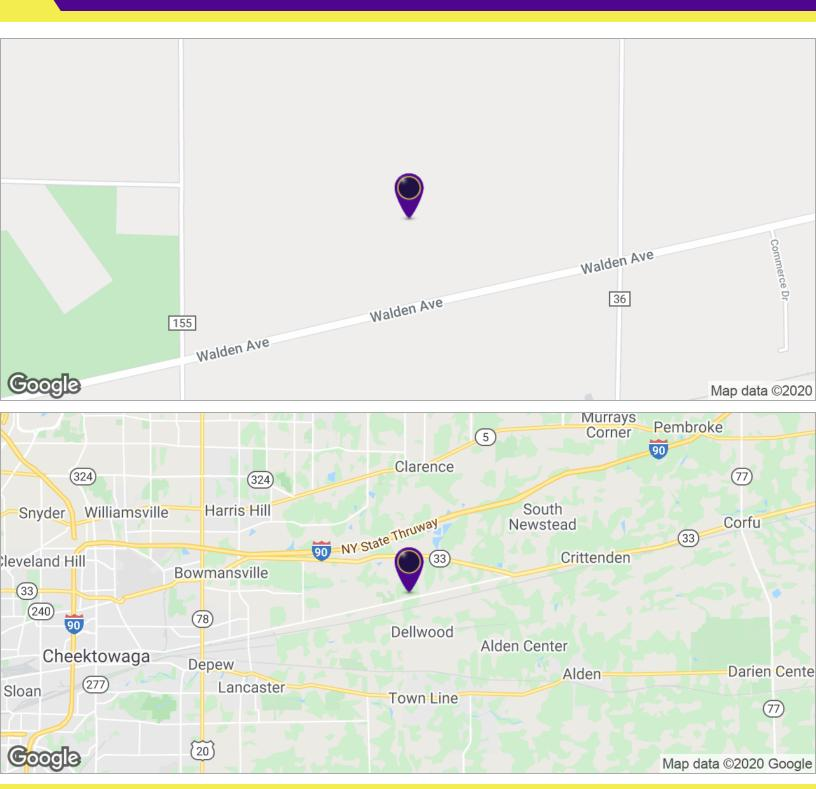
Price / SF: \$0.70 • 479' Frontage on Walden Avenue

· Close Proximity to Major Attractions, Including BUF Airport



## 4622 Walden Avenue

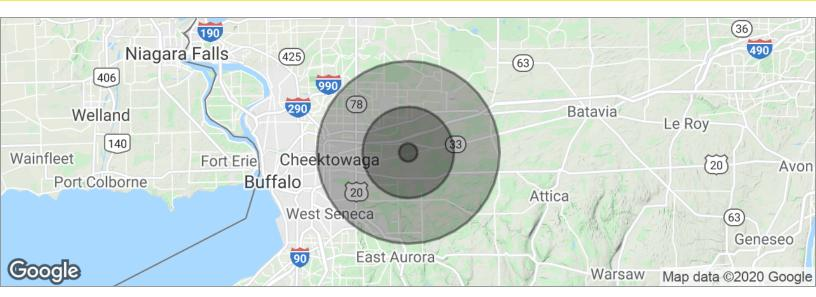
Lancaster, NY 14086





## 4622 Walden Avenue

Lancaster, NY 14086



POPULATION	1 MILE	5 MILES	10 MILES
Total population	1,070	30,601	181,719
Median age	42.6	44.0	42.8
Median age (Male)	40.0	41.9	41.1
Median age (Female)	46.4	46.6	44.7
HOUSEHOLDS & INCOME	1 MILE	5 MILES	10 MILES
HOUSEHOLDS & INCOME  Total households	1 MILE 374	<b>5 MILES</b> 10,729	10 MILES 70,244
Total households	374	10,729	70,244

<sup>\*</sup> Demographic data derived from 2010 US Census