Executive Summary

For Sale

Sunoco - 714 Adkins Blvd.



Property Summary

Sale Price:

Lot Size:

| Property O | verview |
|------------|---------|
|------------|---------|

\$545.000

1.12 Acres

(0.51 Usable)

The Sunoco Property is a retail petroleum outlet with convenience store. There is a small deli and walk-in beverage cooler inside the convenient store and 8 pumping stations outside. The property has excellent street visibility and linkage to I-55. The general commercial, retail, hotel, bank, office and service-oriented uses located along Adkins Blvd generate considerable destination traffic. Neighboring properties include Virginia College, BankPlus, Cracker Barrel and Outback restaurants.

| Building Size: | 1,270 SF |
|----------------|--------------------------------------|
| Year Built: | 2001 |
| Zoning: | C-3 (General Commercial District) |

Location Overview

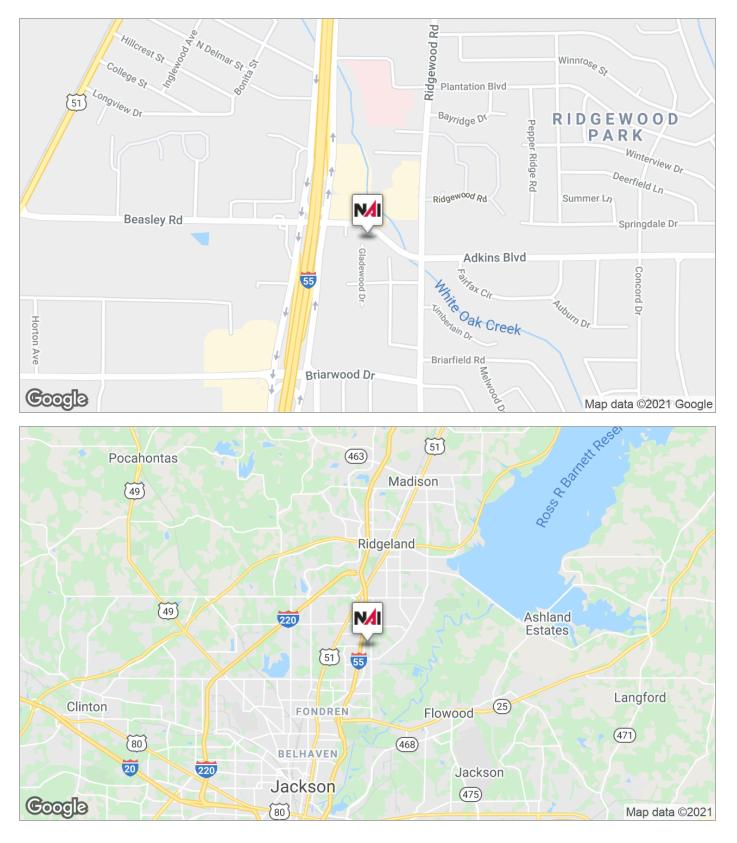
The Sunoco Property is approximately 1.12 acres (0.51 usable acres); the site adjoins the White Oak Creek to the north on Adkins Blvd. Adkins Blvd is a primary route through a defined neighborhood and a heavily trafficked exit on I-55. The area experiences considerable commuter and transient traffic. The private drives located on each side of the subject further increase traffic around the subject. The property has minor-corner influence, excellent visibility and 182.23 feet of frontage on Adkins Blvd.



Location Maps

For Sale

Sunoco - 714 Adkins Blvd.



NUCR Properties

Additional **Photos**

For Sale

Sunoco - 714 Adkins Blvd.





NUCR Properties

Sunoco - 714 Adkins Blvd. Retailer Map





Sunoco - 714 Adkins Blvd. Site Map

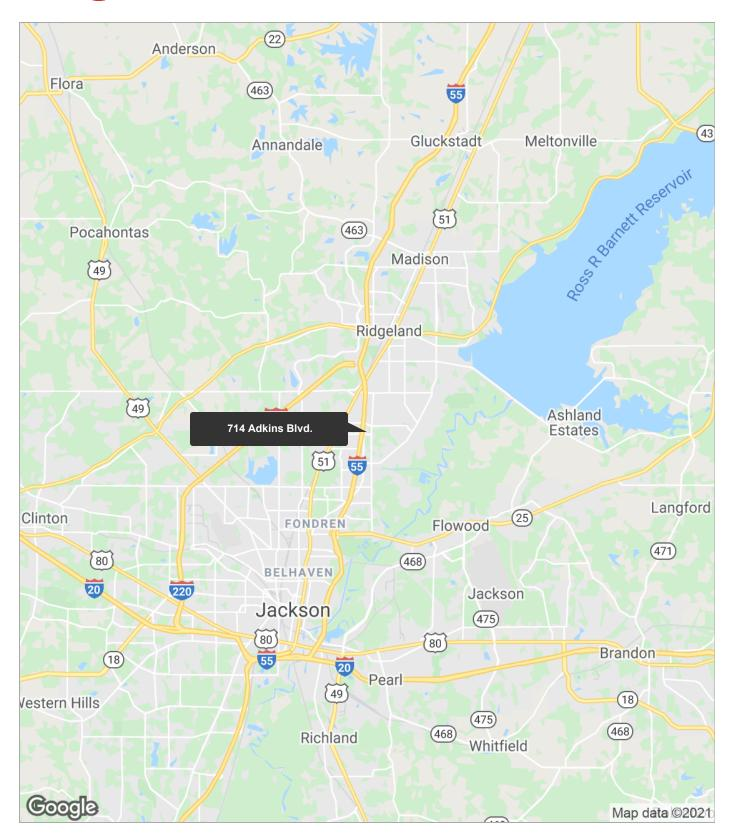


NUCR Properties

Regional Map

For Sale

Sunoco - 714 Adkins Blvd.

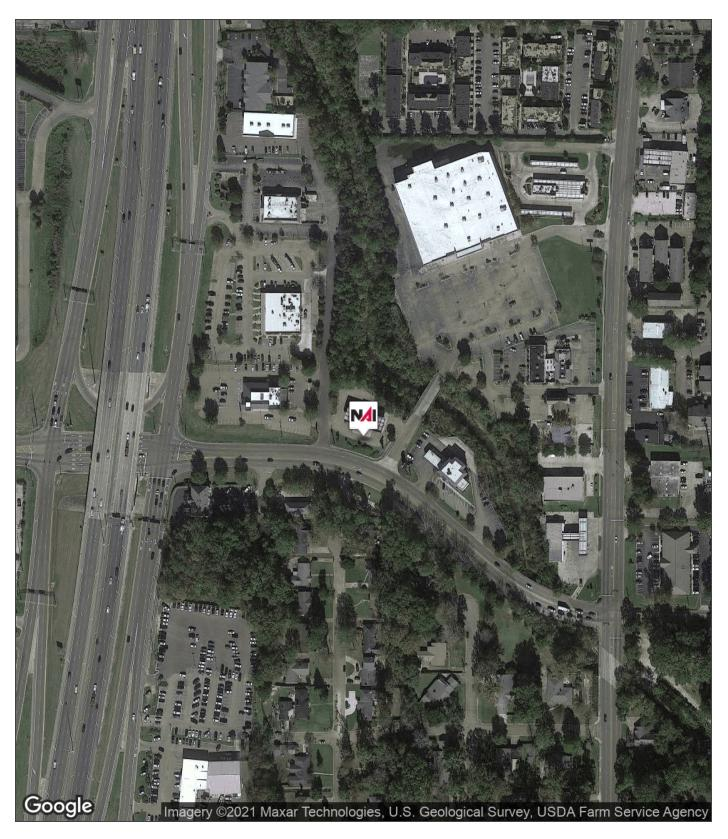


NIUCR Properties

Aerial Map

For Sale

Sunoco - 714 Adkins Blvd.

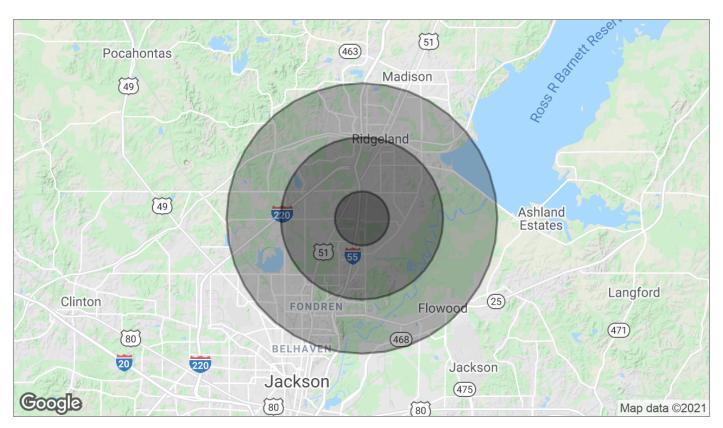


NUCR Properties

Demographics Map

For Sale

Sunoco - 714 Adkins Blvd.



| Population | 1 Mile | 3 Miles | 5 Miles |
|---------------------|-----------|-----------|-----------|
| TOTAL POPULATION | 8,057 | 56,754 | 106,985 |
| MEDIAN AGE | 32.9 | 33.4 | 35.2 |
| MEDIAN AGE (MALE) | 30.9 | 32.4 | 34.4 |
| MEDIAN AGE (FEMALE) | 34.6 | 34.2 | 35.8 |
| Households & Income | 1 Mile | 3 Miles | 5 Miles |
| TOTAL HOUSEHOLDS | 3,187 | 22,837 | 43,903 |
| # OF PERSONS PER HH | 2.5 | 2.5 | 2.4 |
| AVERAGE HH INCOME | \$61,096 | \$65,715 | \$71,905 |
| AVERAGE HOUSE VALUE | \$156,808 | \$207,546 | \$217,678 |
| Race | 1 Mile | 3 Miles | 5 Miles |
| % WHITE | 36.5% | 40.0% | 45.1% |
| % BLACK | 58.3% | 56.2% | 51.1% |
| % ASIAN | 0.2% | 1.1% | 1.5% |
| % HAWAIIAN | 0.0% | 0.0% | 0.0% |
| % INDIAN | 0.4% | 0.2% | 0.1% |
| % OTHER | 4.5% | 2.3% | 1.9% |
| Ethnicity | 1 Mile | 3 Miles | 5 Miles |
| % HISPANIC | 5.6% | 4.3% | 3.5% |

* Demographic data derived from 2010 US Census

