HEAVY PRICE REDUCTION

WAREHOUSE 365 10098 TWIN CITIES ROAD GALT, CA.95632 **DANIEL MUELLER** AVAILABLE SALE CRLEASE **Executive Director** 916 704 9341 dmueller@muellercommercial.com Cal DRE# 01829919 CENTURY 21.



APN 148-0240-016

TOTAL AVAILABLE +/- 44,120 Square feet

LAND SIZE +/- 15.71 acres

OFFICE SF +/- 800 SF and 2 restrooms

CLEAR HIGHT +/- 20' - 34'

INDICATED POWER 400 amp, 277/480 volt, 3 phase

GL DOORS Seven (7) /5-12 x14 , 2-10 x12)





\$ SALE PRICE \$2,250,000.00 \$1,990,000.00

\$ LEASE RATE

\$0.70 PSF
MODIFIED GROSS

(P) HIGHLIGHTS


- Metal clear span construction
- Upgraded power and electrical throughout
- Skylights
- Fenced / large paved yard area
- Located 1/4 mile west of Hwy 99 at Twin Cities Road
- Excellent freeway acces to Hwy 99
- Excellent opportunity providing flexibility for a variety of agriculture related uses
- Upgrades T-5 lighting with food grade lens
- Rail Spur, Rail Service possible













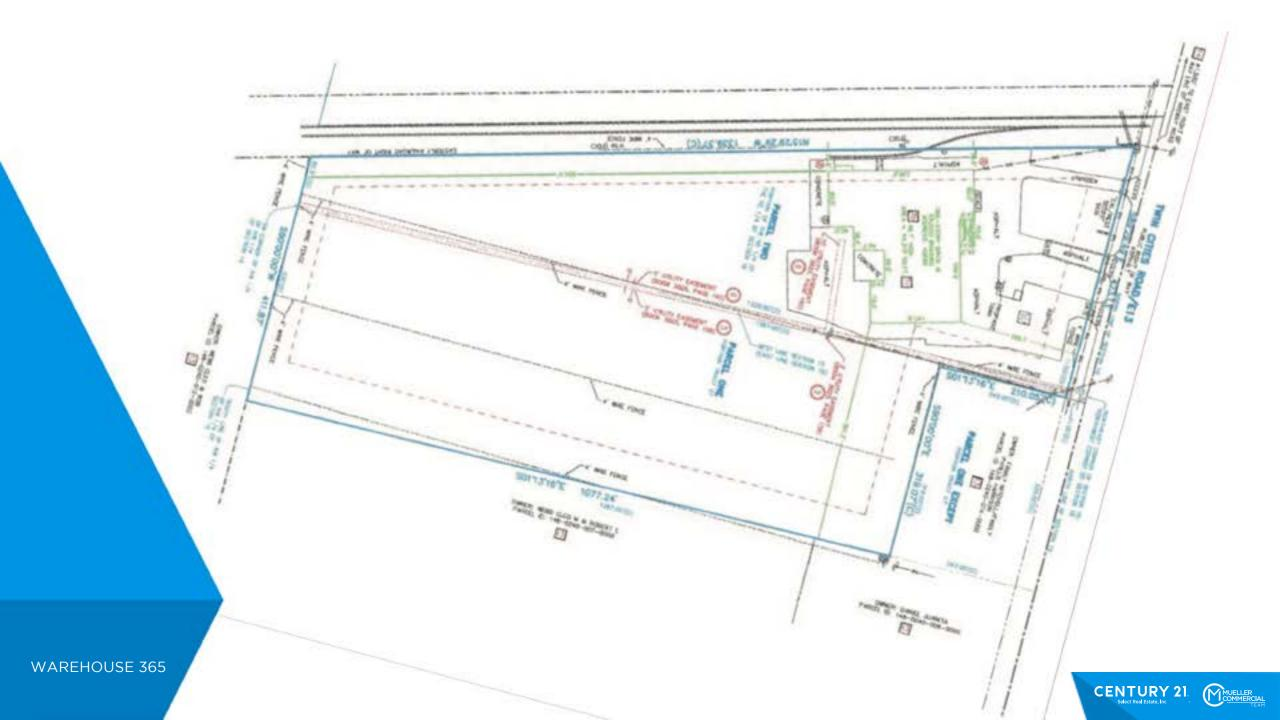


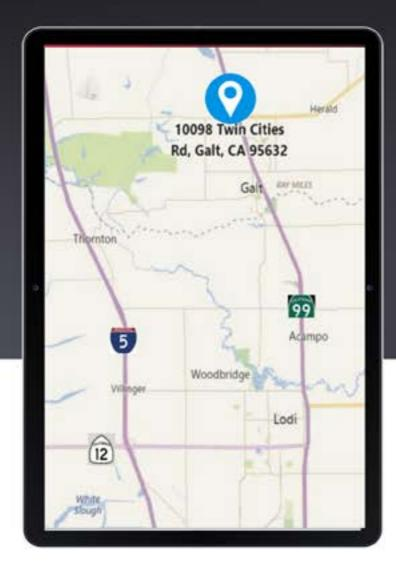












DEMOGRAPHICS

	1 MILE	3 MILE	5 MILE
2024 PROJECTION	1,754	26,640	33,484
2019 ESTIMATE	1,620	25,292	31,736
2010 CENSUS	1,201	22,910	28,453
GROWTH 2019 - 2024	8.27%	5.33%	5.51%
GROWTH 2010 - 2019	34.89%	10.40%	11.54%



HOUSEHOLDS

	1 WILE	3 MILE	5 MILE
2024 PROJECTION	682	8,581	10,557
2019 ESTIMATE	623	8,120	9,983
2010 CENSUS	421	7,192	8,808
GROWTH 2019 - 2024	9.47%	5.68%	5.75%
GROWTH 2010 - 2019	47.98%	12.90%	13.34%



HOUSING

	STREET	CROSS STREET	CROSS STREET DIST.	COUNT YEAR	MILES FROM SUBJ.
TWIN CITIES RD	Midway Ave	Midway Ave	0.25 W	2018	.10
TWIN CITIES RD	Stockton Blvd	Stockton Blvd	0.08 E	2018	.28
TWIN CITIES RD	Bergeron Rd	Bergeron Rd	0.04 E	2018	.50
STATE HWY 99			0.00	2018	.52
STATE HWY 99	Twin Cities Rd	Twin Cities Rd	0.43 SE	2018	:52
STATE HWY 99			0.00	2018	.75
STATE HWY 99	Twin Cities Rd	Twin Cities Rd	0.52 NW	2018	.75
WALNUT AVE	Stockton Blvd	Stockton Blvd	0.07 E	2018	.93



BUY

10098
TWIN CITIES ROAD
GALT, CA,95632

CENTURY 21.
Select Real Estate, Inc.



2020 This information has been secured from sources believed to be reliable. Any projections, opinions, assumptions or estimates used are for example only and do not constitute any warranty or representation as to the accuracy of the information. All information should be verified through an independent investigation by the recipient, prior to execution of legal documents or purchase, to determine the suitability of the property for their needs. Logos and/or pictures are displayed for visual purpose only and are the property of their respective owners. CalDRE# 0101224