

FOR LEASE | RETAIL / OFFICE SPACE 18,000 SF | 101 58th St | Retail / Office Space for Lease

101 58th St, Brooklyn, NY 11220

Shlomi Bagdadi 718.437.6100 sb@tristatecr.com Moshe Akiva 718.437.6100 x116 Moshe.A@TriStateCR.com



101 58th St, Brooklyn, NY 11220



Executive Summary



OFFERING SUMMARY

PROPERTY OVERVIEW

_ease Rate:	Negotiable
-------------	------------

Available SF: 18.000 SF

10,000 01

Building Size: 22,750 SF

Lot Size: 33,544 SF

Zoning: M3-1

LOCATION OVERVIEW

Located in the Sunset Park neighborhood of Brooklyn on the corner of 1st Ave near the

ferry and the 59th St subway station.

Nearest Transit: N & R trains at 59th St and the B11 bus line.

Nearby tenants include Dunkin', Subway, Blink Fitness, McDonald's, Taco Bell, Sunset

Bagels, Sunway Pharmacy, Papa Johns, NYU Langone Hospital, BMW of Brooklyn, Premier

Ford of Bay Ridge, and more!



101 58th St, Brooklyn, NY 11220



Additional Photos











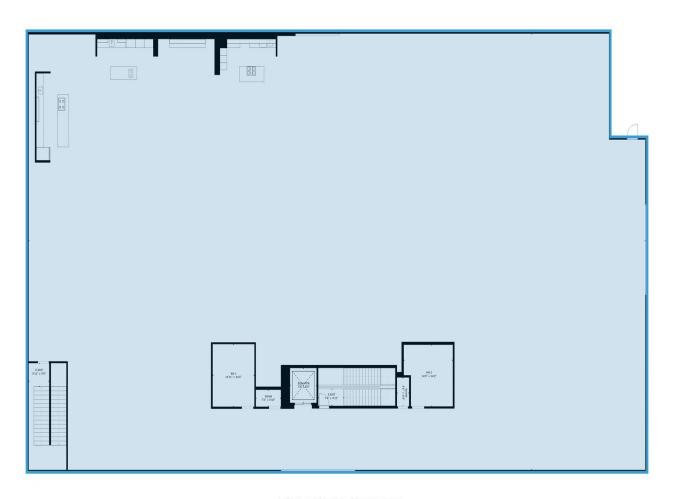




101 58th St, Brooklyn, NY 11220



Floor Plans



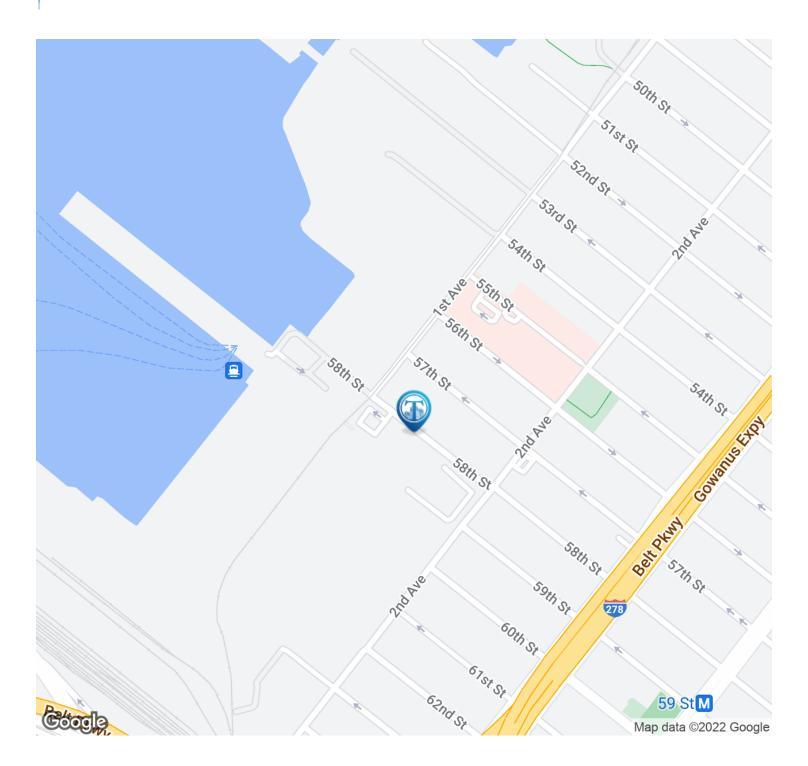
101 58TH STREETTOTAL AVAILABLE SPACE 18,000 SF



101 58th St, Brooklyn, NY 11220



Location Map

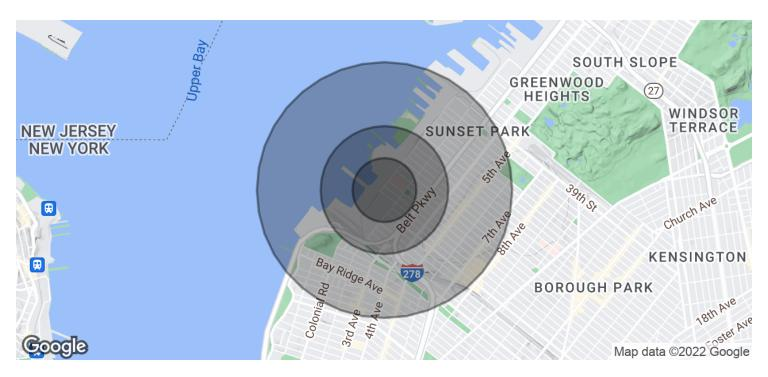




101 58th St, Brooklyn, NY 11220



Demographics Map & Report



POPULATION	0.25 MILES	0.5 MILES	1 MILE
Total Population	2,059	12,781	76,111
Average Age	33.0	33.8	36.4
Average Age (Male)	35.6	34.6	36.5
Average Age (Female)	30.5	32.6	36.4
HOUSEHOLDS & INCOME	0.25 MILES	0.5 MILES	1 MILE
HOUSEHOLDS & INCOME Total Households	0.25 MILES 660	0.5 MILES 4,110	1 MILE 26,762
Total Households	660	4,110	26,762

^{*} Demographic data derived from 2020 ACS - US Census



101 58th St, Brooklyn, NY 11220



Retailer Map

