

# FOR LEASE | OFFICE SPACE 3,000 SF | 3387 3rd Ave | Office Space for Lease

3387 3rd Ave, Bronx, NY 10456

Shlomi Bagdadi 718.437.6100 sb@tristatecr.com Dov Bleich 718.437.6100 x111 Dov.B@TriStateCR.com



3387 3rd Ave, Bronx, NY 10456



#### **Executive Summary**



#### **OFFERING SUMMARY**

Lease Rate: Call to: 718-437-6100

Available SF: 3,000 SF

Building Size: 5,566 SF

Lot Size: 7.190 SF

Zoning: M1-1/R7-2

#### **PROPERTY OVERVIEW**

Private office with private entrance Corner property with tons of sunlight

High Ceilings

Terrace

Can possibly have wrap-around exposure

#### **LOCATION OVERVIEW**

Located in the prime center of Morrisania neighborhood of the Bronx between E 166th St & E 167th St near the Prospect Ave train station and has multiple parking lots available on the block.

Nearest Transit: 2 & 5 at Prospect Ave, B & D at 167th St, and BX21 bus line.

Nearby tenants include Dunkin', Family Dollar, Food Bazaar, McDonald's, Chipotle, T-Mobile, Popeyes, Rite Aid, Retro Fitness, BP, Panda, Speedway, CVS, and more!



3387 3rd Ave, Bronx, NY 10456



#### **Additional Photos**















3387 3rd Ave, Bronx, NY 10456



#### **Additional Photos**












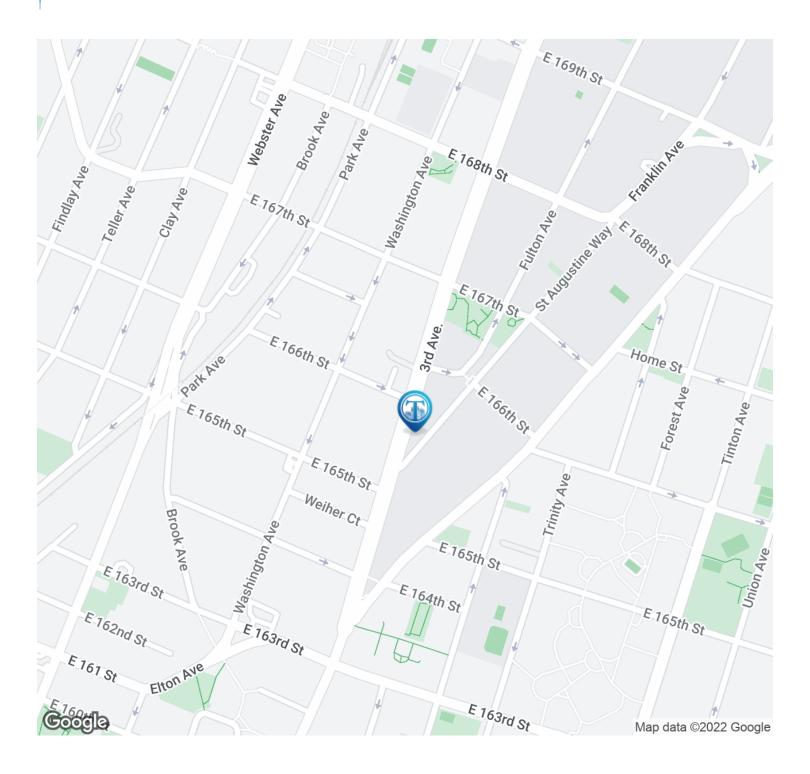




3387 3rd Ave, Bronx, NY 10456



### Location Map

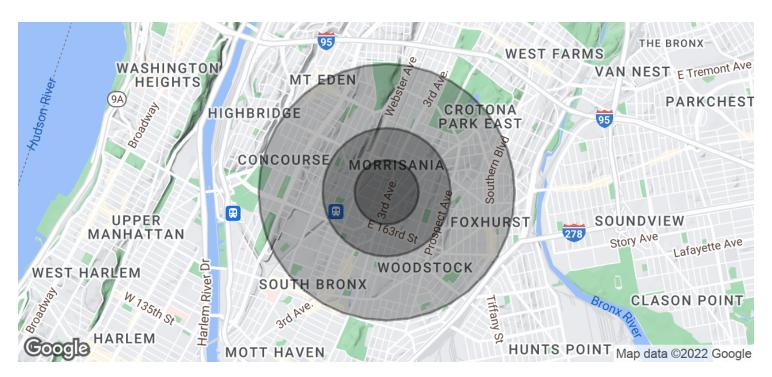




3387 3rd Ave, Bronx, NY 10456



### Demographics Map & Report



POPULATION	0.25 MILES	0.5 MILES	1 MILE
Total Population	12,300	53,122	200,775
Average Age	33.5	32.9	33.3
Average Age (Male)	34.6	32.2	31.7
Average Age (Female)	32.6	33.7	35.5
HOUSEHOLDS & INCOME	0.25 MILES	0.5 MILES	1 MILE
HOUSEHOLDS & INCOME Total Households	<b>0.25 MILES</b> 4,241	<b>0.5 MILES</b> 19,578	<b>1 MILE</b> 75,165
Total Households	4,241	19,578	75,165

 $<sup>^{*}</sup>$  Demographic data derived from 2020 ACS - US Census



3387 3rd Ave, Bronx, NY 10456



### Retailer Map



