

FOR LEASE | OFFICE SPACE 5,000 SF (LL) Finished Office Space for lease in Bushwick!

12 Park Street, Brooklyn, NY 11206

Shlomi Bagdadi 718.437.6100 sb@tristatecr.com



12 Park Street, Brooklyn, NY 11206

Executive Summary



OFFERING SUMMARY

Lease Rate:

PROPERTY OVERVIEW

Available SF: 5,000 SF (LL) Finished Office Space for lease in Bushwick!

Highlights:

-Lower level Upon Request - Finished fu

-Finished, fully built out

-Divisible

-Turn key

Lot Size: 15,000 SF

-Pre-wired for internet and electric

LOCATION OVERVIEW

Year Built: 1920 Located in Bushwick, in close proximity to the Flushing Ave transit stop.

Public Transit: J & M train at Flushing Ave.

Building Size: 37,313 SF Nearby local tenants include,

-Planet Fitness, Bravo Supermarkets, Starbucks, Dunkin', Popular Bank, Ange Noir Cafe,

SEY Coffee, Burly Cofee. Momo Sushi Shack


Zoning: C8-2



12 Park Street, Brooklyn, NY 11206

Additional Photos





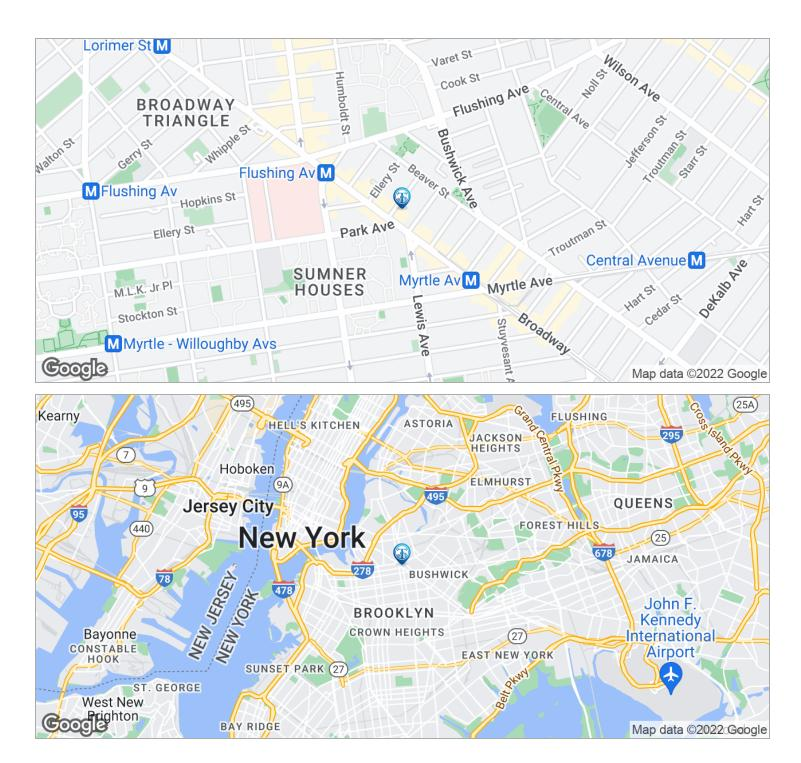


Broker is relying on Landlord or other Landlord-supplied sources for the accuracy of said information and has no knowledge of the accuracy of it. Broker makes no representation and/or warranty, expressed or implied, as to the accuracy of such information.



12 Park Street, Brooklyn, NY 11206

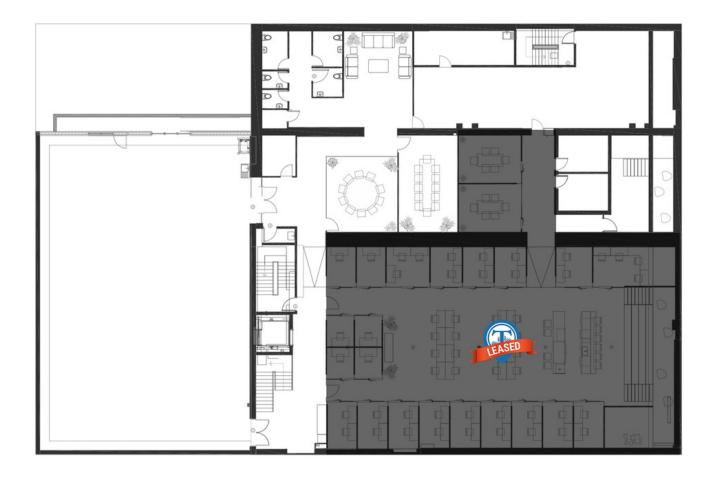
Location Maps





12 Park Street, Brooklyn, NY 11206

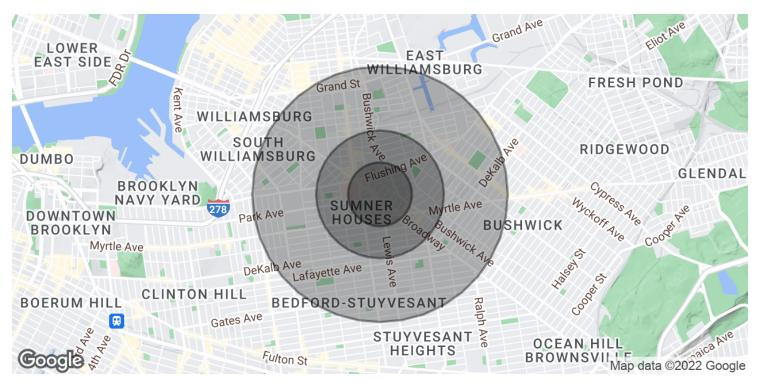
Floor Plan





12 Park Street, Brooklyn, NY 11206

Demographics Map & Report



POPULATION	0.25 MILES	0.5 MILES	1 MILE
Total Population	10,973	43,016	159,584
Average Age	28.7	28.8	29.4
Average Age (Male)	26.4	26.1	27.3
Average Age (Female)	29.2	30.2	31.4
HOUSEHOLDS & INCOME	0.25 MILES	0.5 MILES	1 MILE
Total Households	3,790	15,063	57,032
# of Persons per HH	2.9	2.9	2.8
Average HH Income	\$34,277	\$36,178	\$41,611

^{*} Demographic data derived from 2010 US Census



12 Park Street, Brooklyn, NY 11206

Retailer Map



