

# FOR LEASE | RETAIL SPACE 2,500 SF Warehouse | Storage Space in Bushwick


1433 Dekalb Ave, Brooklyn, NY 11237

Shlomi Bagdadi 718.437.6100 sb@tristatecr.com

1433 Dekalb Ave, Brooklyn, NY 11237



### **Executive Summary**



#### **OFFERING SUMMARY**

#### **PROPERTY OVERVIEW**

**Available SF:** 2,500 SF Warehouse | Storage Space in Bushwick

Highlights:

-Drive Down Ramp

-Electric Gate

**Lease Rate:** Upon Request -HVAC System

& many more!

#### **LOCATION OVERVIEW**

Located in Bushwick near the D train at the Knickerbocker Ave / Myrtle Ave train station,

Short walk to the B38, B54, and B60 bus stops. Nearby national tenants include,

-Capital One

-Starbucks

-CVS Pharmacy

**Building Size:** 21,666 SF -Bank of America

-Dunkin Donuts

-Rite Aid

-Rite Ald -Citi Bank

-Santander

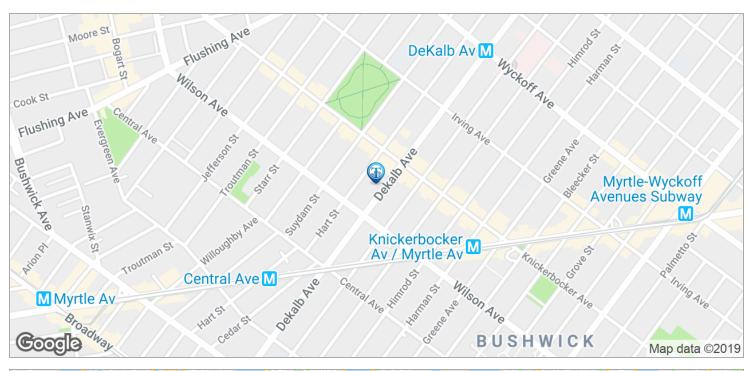
**Zoning:** R6 & many more!



1433 Dekalb Ave, Brooklyn, NY 11237



**Location Maps** 



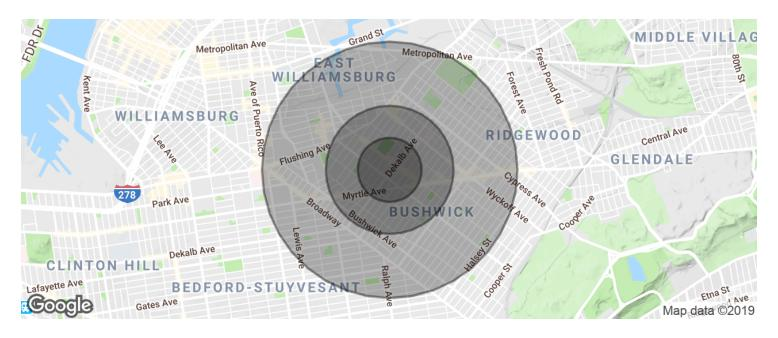




1433 Dekalb Ave, Brooklyn, NY 11237



### Demographics Map & Report



POPULATION	<b>0.25 MILES</b>	0.5 MILES	1 MILE
Total population	15,394	53,240	156,337
Median age	29.0	28.8	29.9
Median age (Male)	27.8	27.8	28.5
Median age (Female)	31.4	30.2	31.6
HOUSEHOLDS & INCOME	0.25 MILES	0.5 MILES	1 MILE
HOUSEHOLDS & INCOME Total households	<b>0.25 MILES</b> 4,884	<b>0.5 MILES</b> 16,632	<b>1 MILE</b> 51,288
Total households	4,884	16,632	51,288

 $<sup>^{</sup>st}$  Demographic data derived from 2010 US Census



1433 Dekalb Ave, Brooklyn, NY 11237



#### Retailer Map



